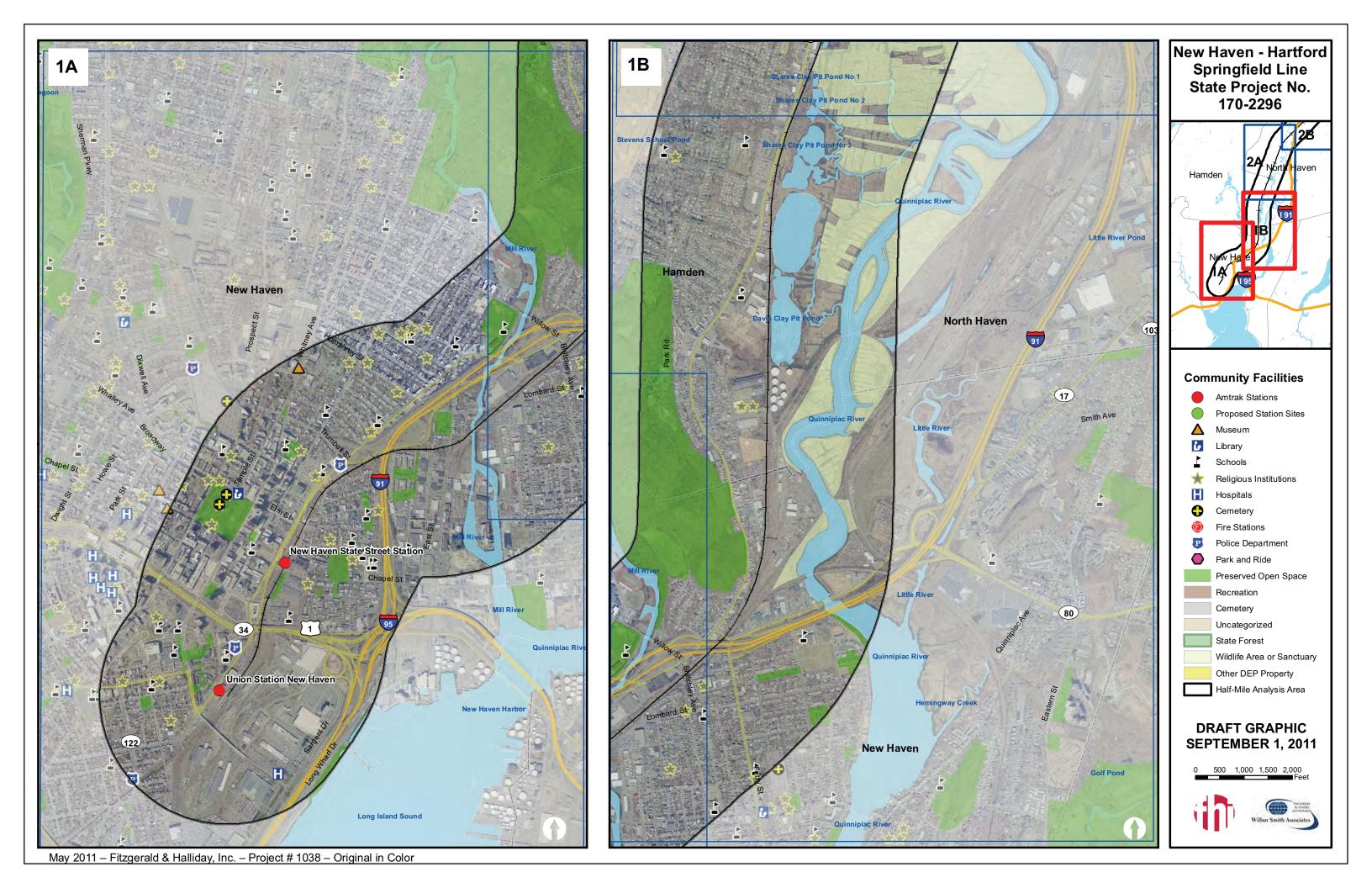
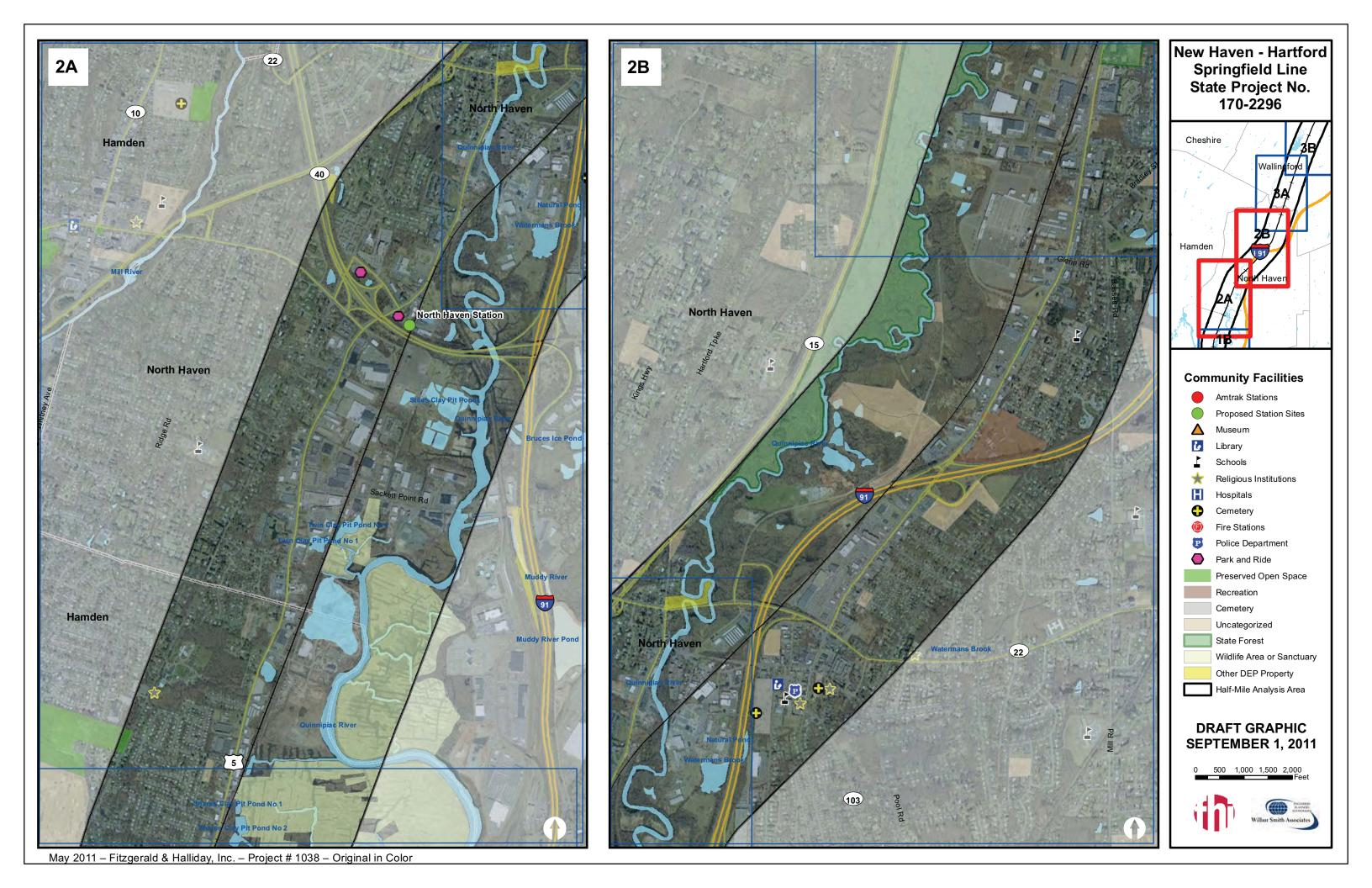
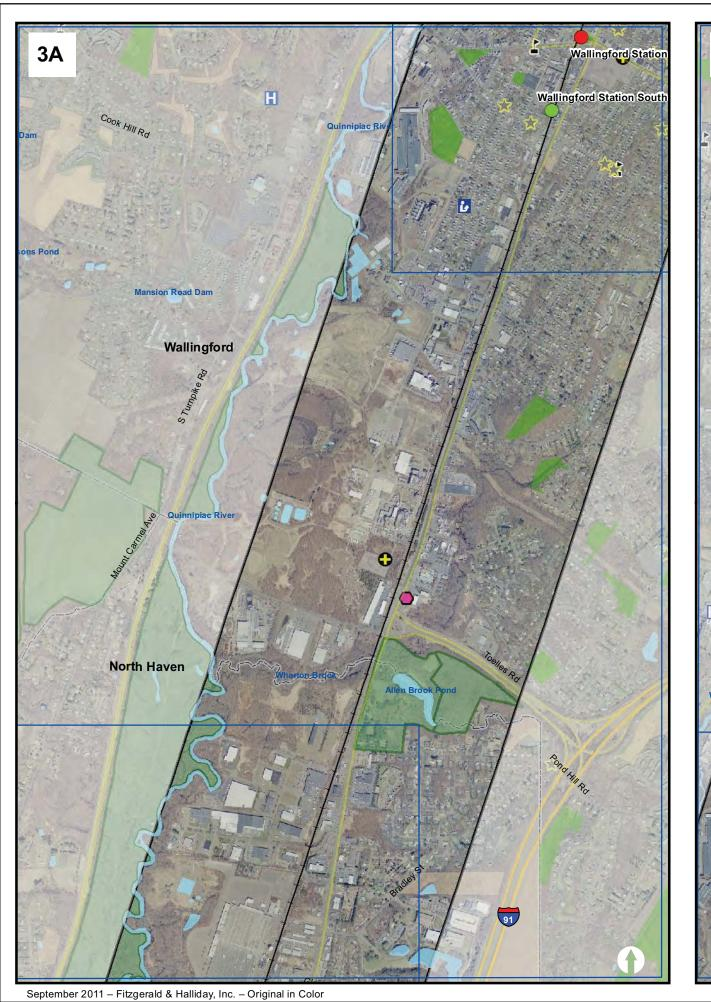
## SECTION 2 – ENVIRONMENTAL RESOURCE GRAPHICS

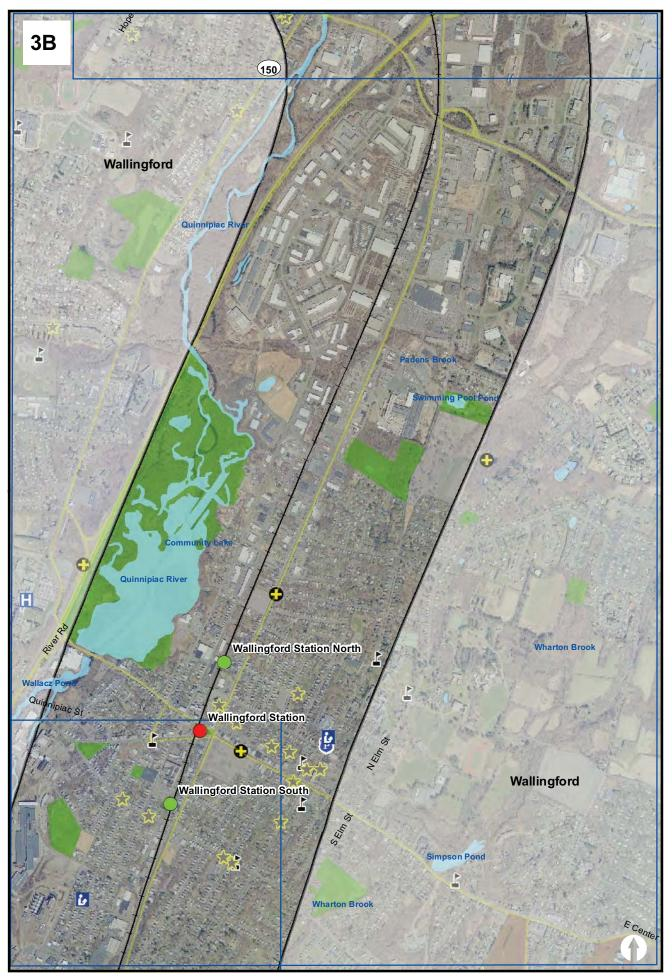
- 2.1 Community Facilities (Sheets 1-12)
- 2.2 Median Household Income (Sheets 1-12)
  - 2.3 Minority Population (Sheets 1-12)
    - 2.4 Farmland Soils (Sheets 1-28)
  - 2.5 Groundwater Quality (Sheets 1-11)
  - 2.6 Hazardous Materials (Sheets 1-28)
  - 2.7 Historic Resources (Sheets 1-28)
    - 2.8 Flood Maps (Sheets 1-28)
      - 2.9 Noise (Sheets 1-21)
  - 2.10 Surface Water Quality (Sheets 1-12)
- 2.11 Wetlands and T&E Habitat (Sheets 1-28)



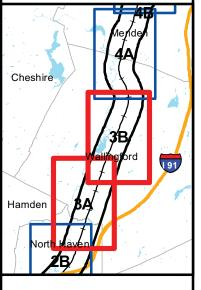








New Haven - Hartford Springfield Line State Project No. 170-2296



## **Community Facilities**

- Amtrak Stations
- Proposed Station Sites
- Museum
- Library
- Schools
- Religious Institutions
- Hospitals
- Cemetery
- Fire Stations
- Police Department
- Park and Ride
- Preserved Open Space
- Recreation
- Cemetery
- Uncategorized
- State Forest
- Wildlife Area or Sanctuary
- Other DEP Property
- Half-Mile Analysis Area

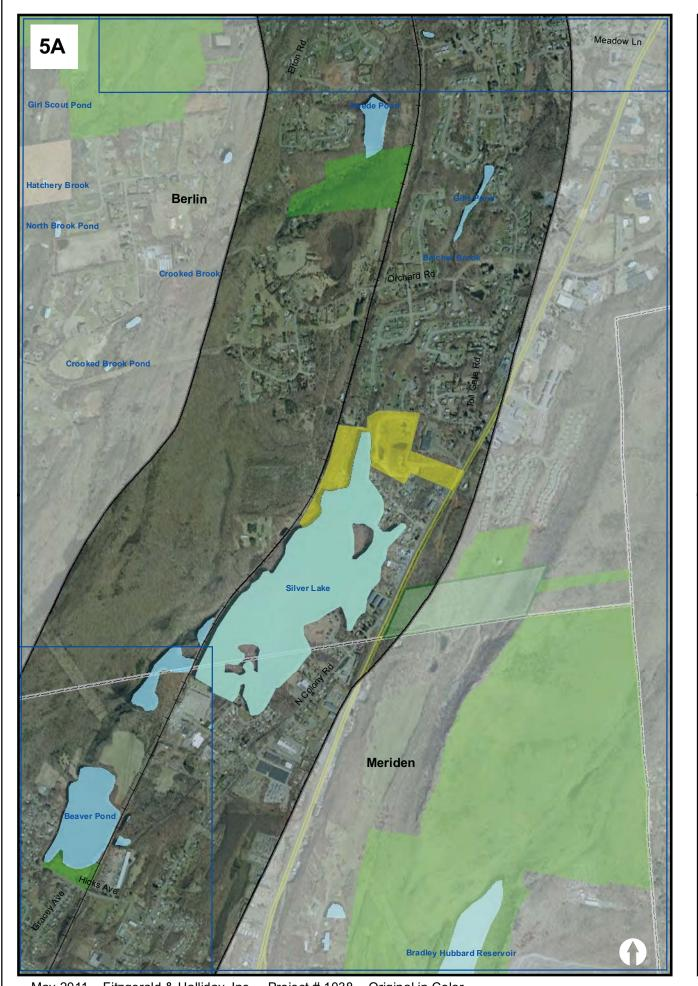
DRAFT GRAPHIC SEPTEMBER 1, 2011

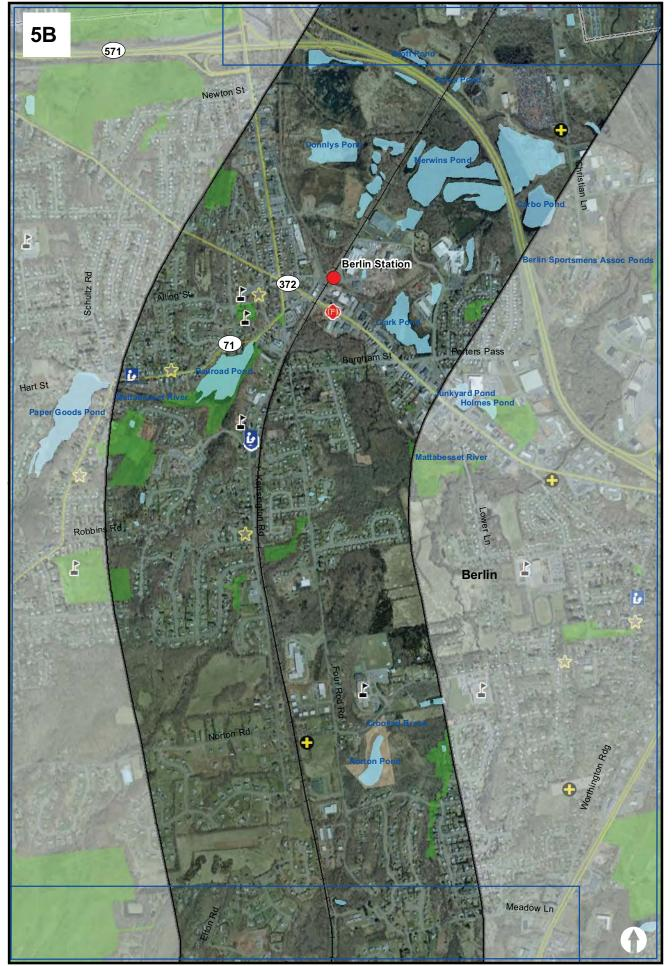
0 500 1,000 1,500 2,000 Fee











New Haven - Hartford **Springfield Line** State Project No. 170-2296 **Community Facilities** Amtrak Stations Proposed Station Sites Museum Library Schools Religious Institutions Hospitals

- Cemetery
- Fire Stations
- Police Department
- Park and Ride
- Preserved Open Space
- Recreation
- Cemetery
- Uncategorized
- State Forest
- Wildlife Area or Sanctuary
- Other DEP Property
- Half-Mile Analysis Area

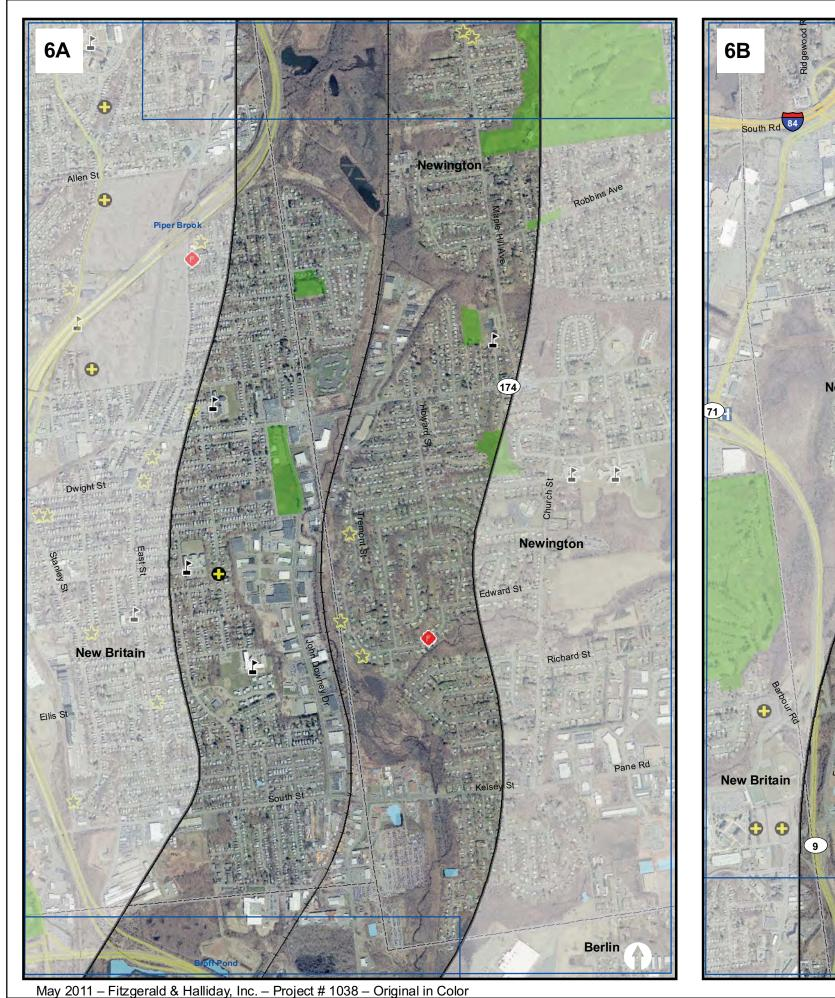
## **DRAFT GRAPHIC SEPTEMBER 1, 2011**

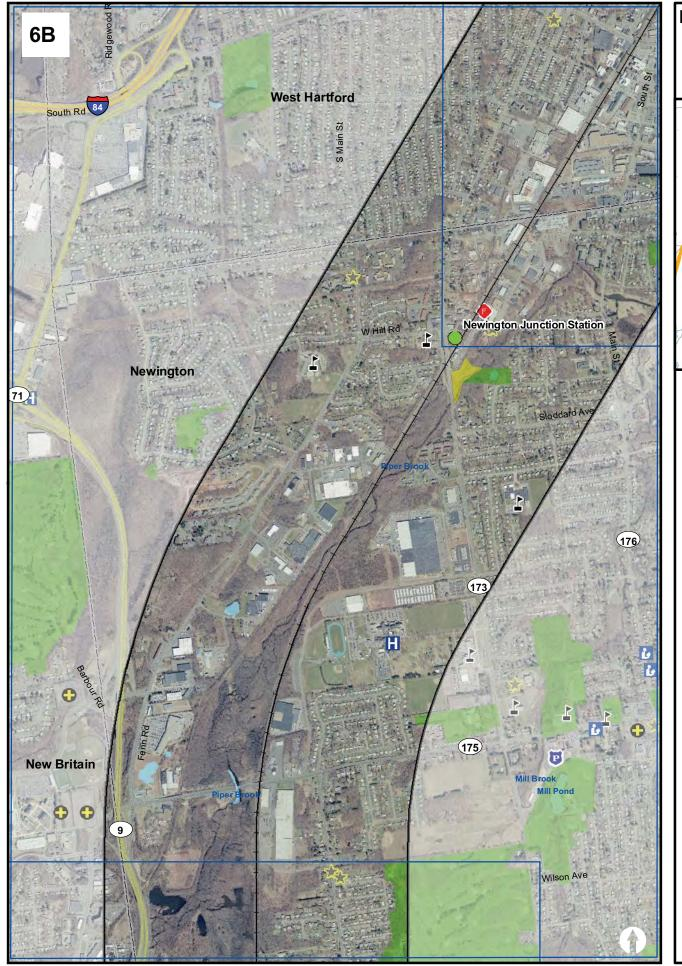
500 1,000 1,500 2,000



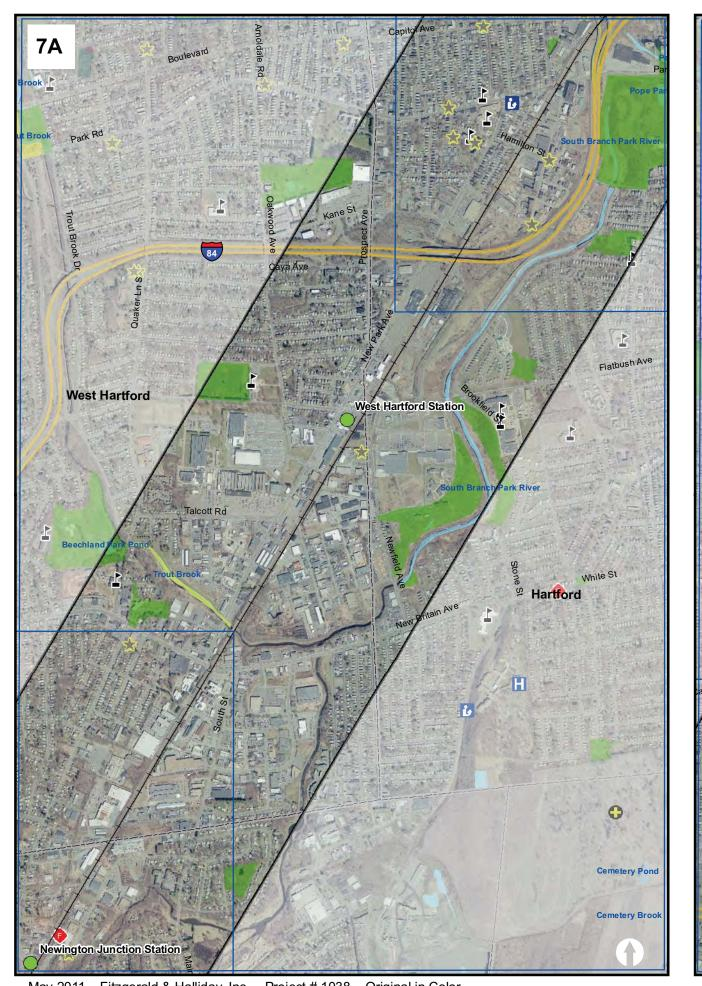


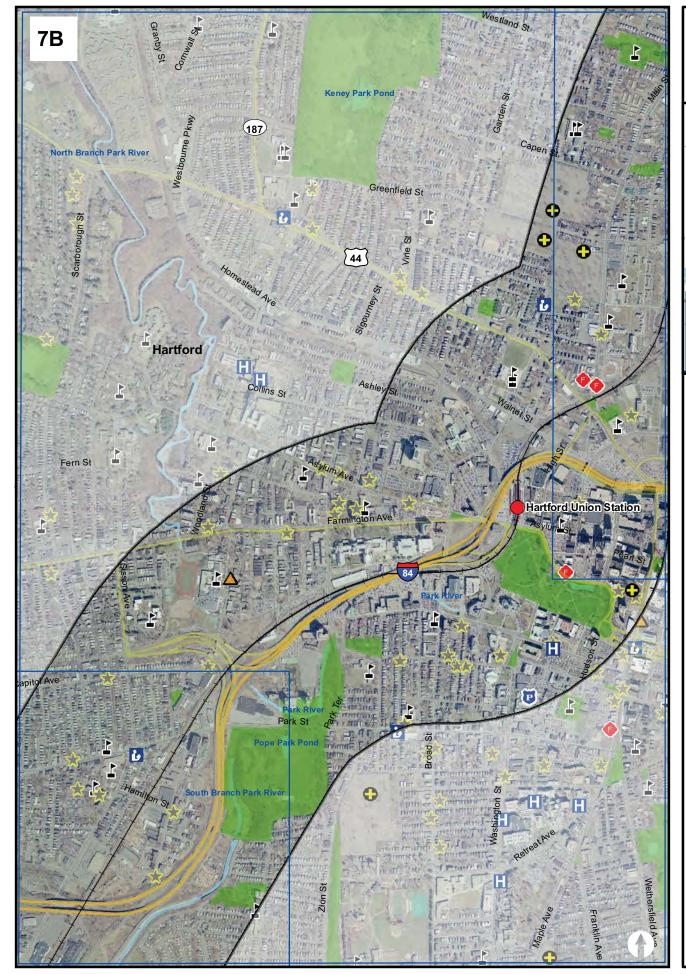
May 2011 - Fitzgerald & Halliday, Inc. - Project # 1038 - Original in Color

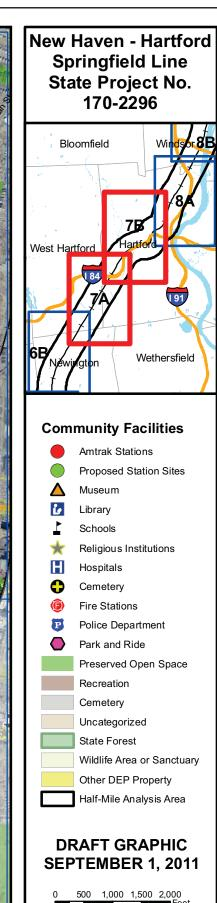




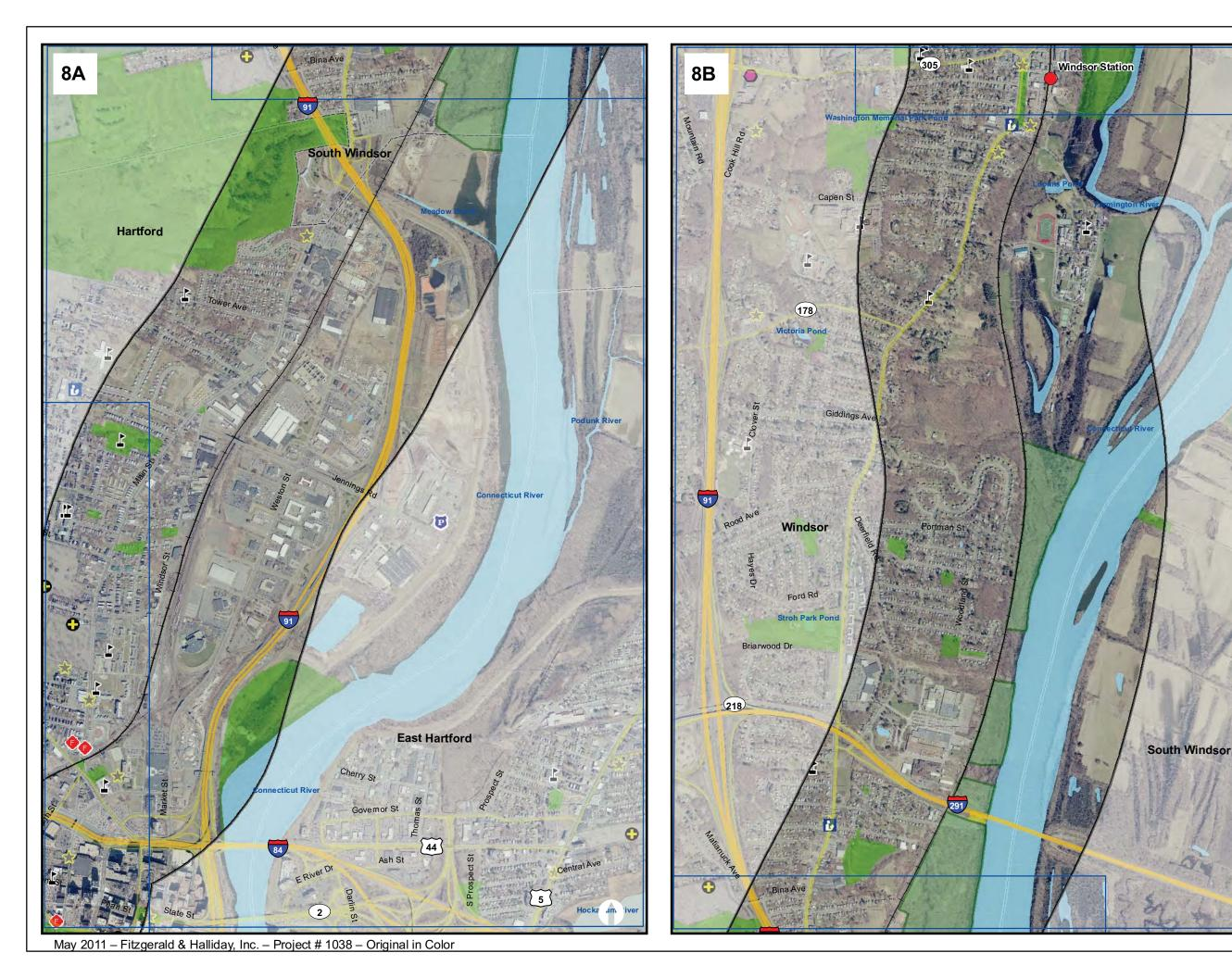


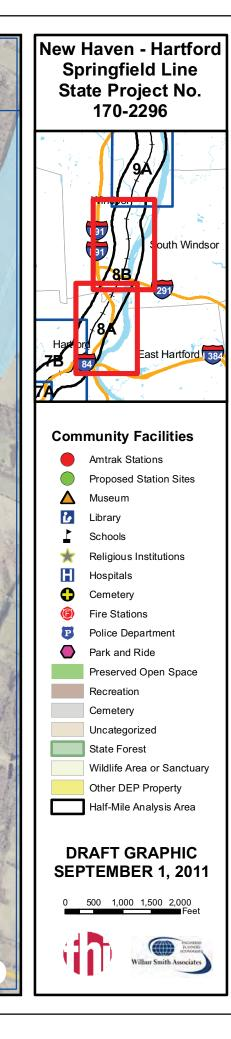


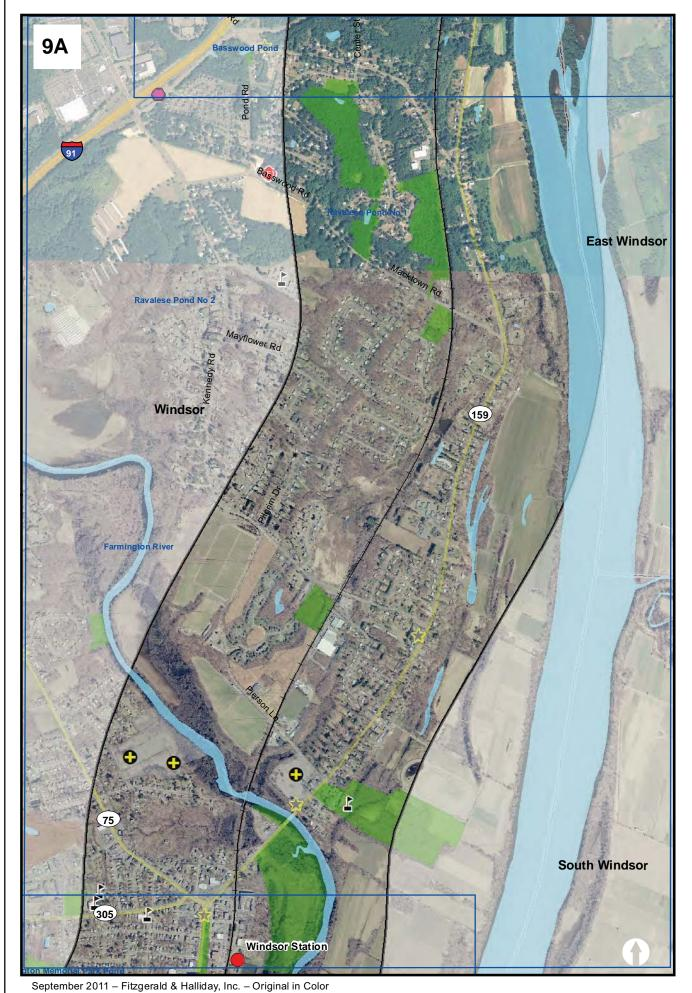


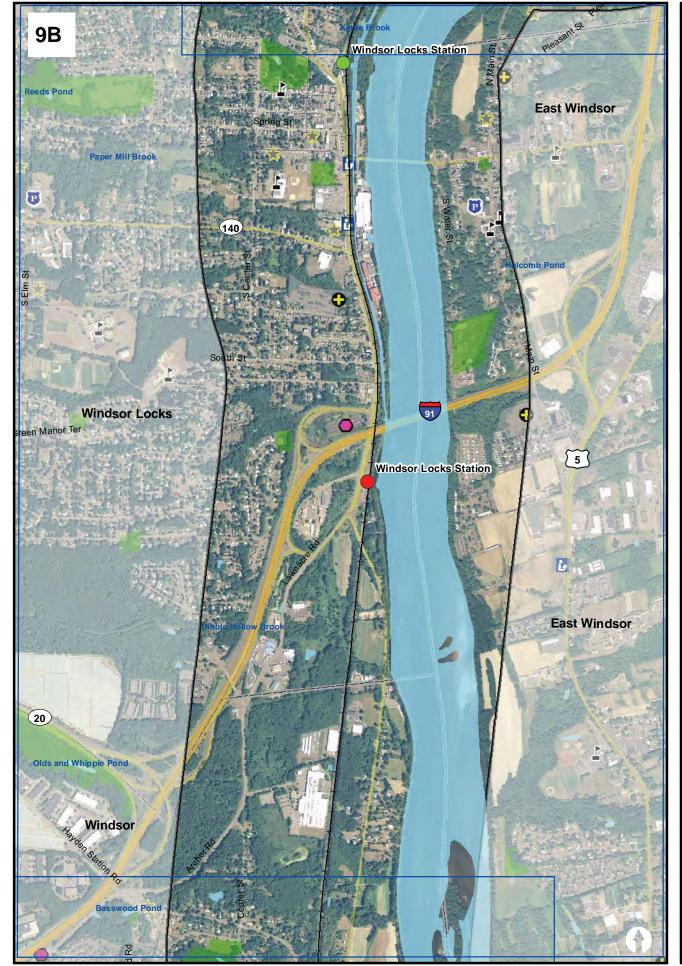


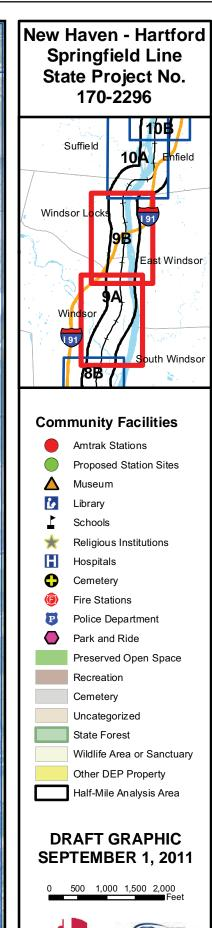
May 2011 - Fitzgerald & Halliday, Inc. - Project # 1038 - Original in Color

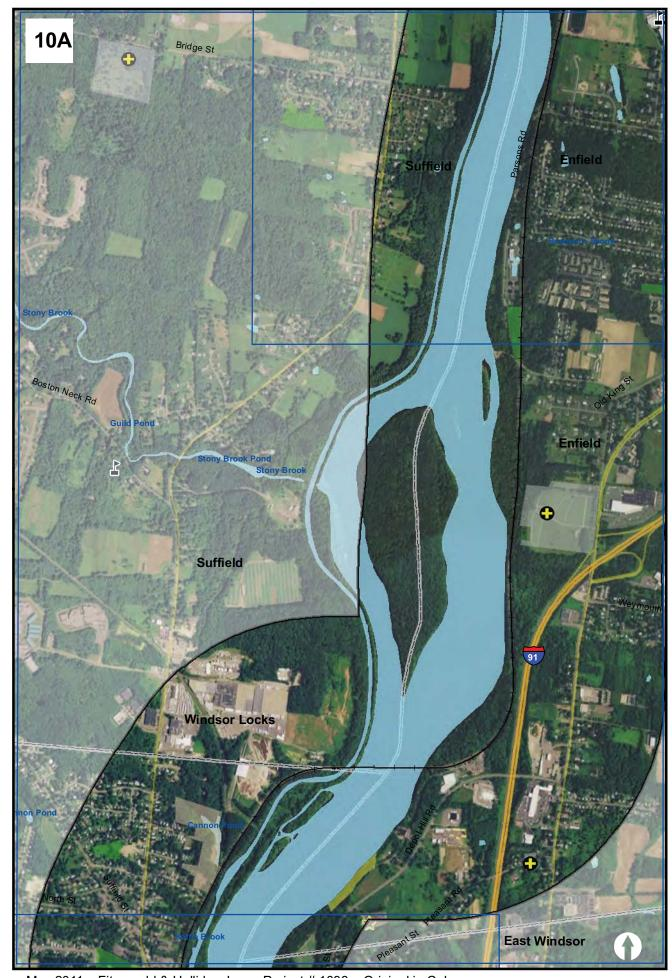


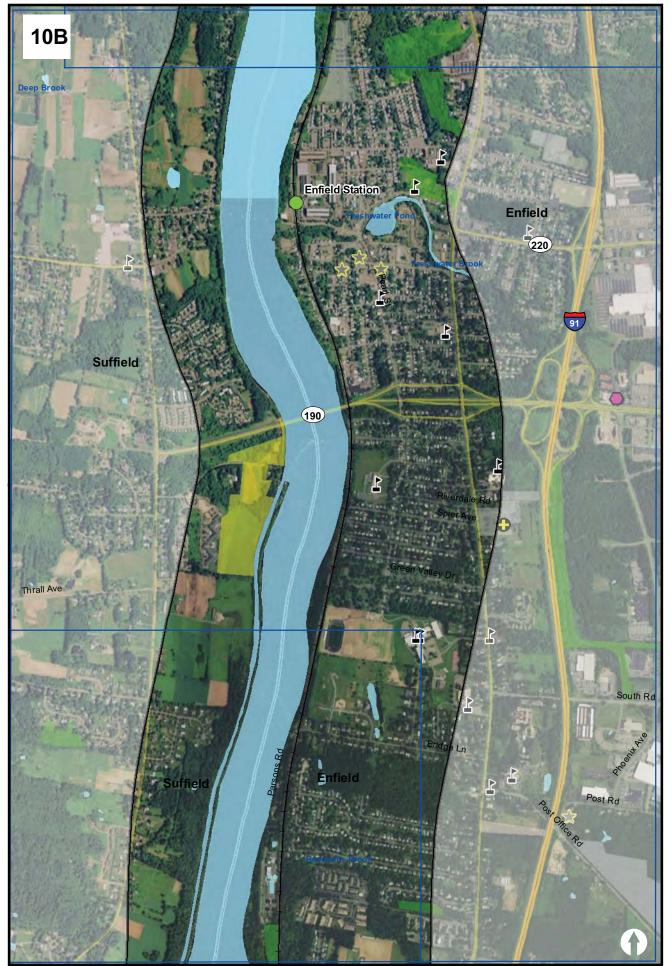




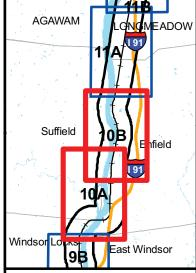








New Haven - Hartford Springfield Line State Project No. 170-2296



### **Community Facilities**

- Amtrak Stations
- Proposed Station Sites
- Museum
- Library
- Schools
- Religious Institutions
- Hospitals
- Cemetery
- Fire Stations
- Police Department
- Park and Ride
- Preserved Open Space
- Recreation
- Cemetery
- Uncategorized
- State Forest
- Wildlife Area or Sanctuary
- Other DEP Property
- Half-Mile Analysis Area

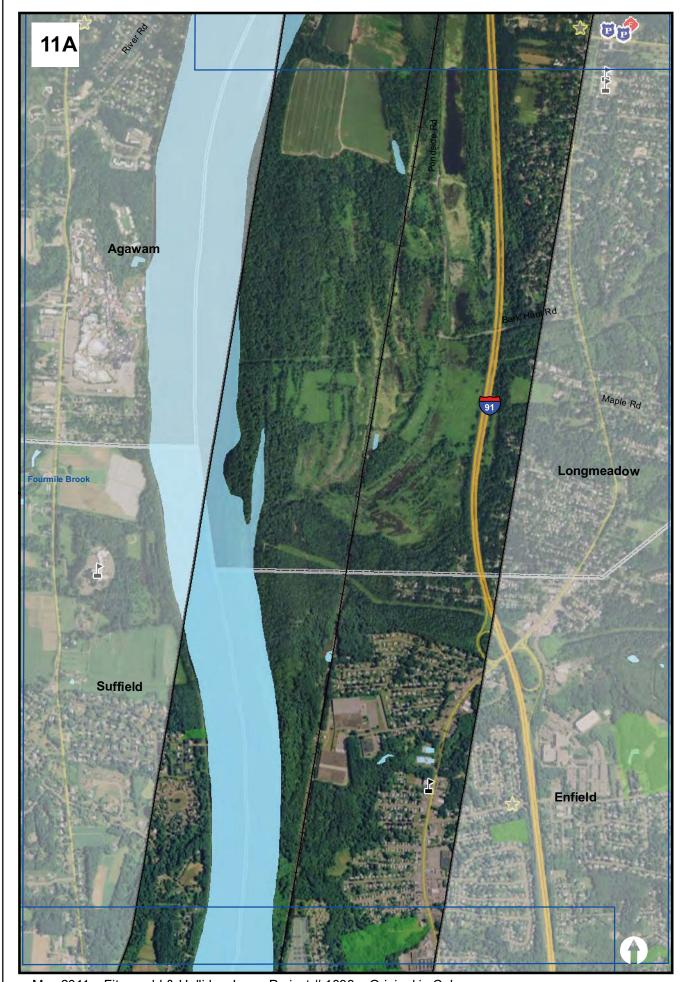
DRAFT GRAPHIC SEPTEMBER 1, 2011

0 500 1,000 1,500 2,000 Feet



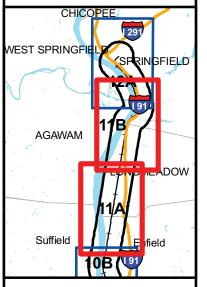


May 2011 - Fitzgerald & Halliday, Inc. - Project # 1038 - Original in Color





## New Haven - Hartford Springfield Line State Project No. 170-2296



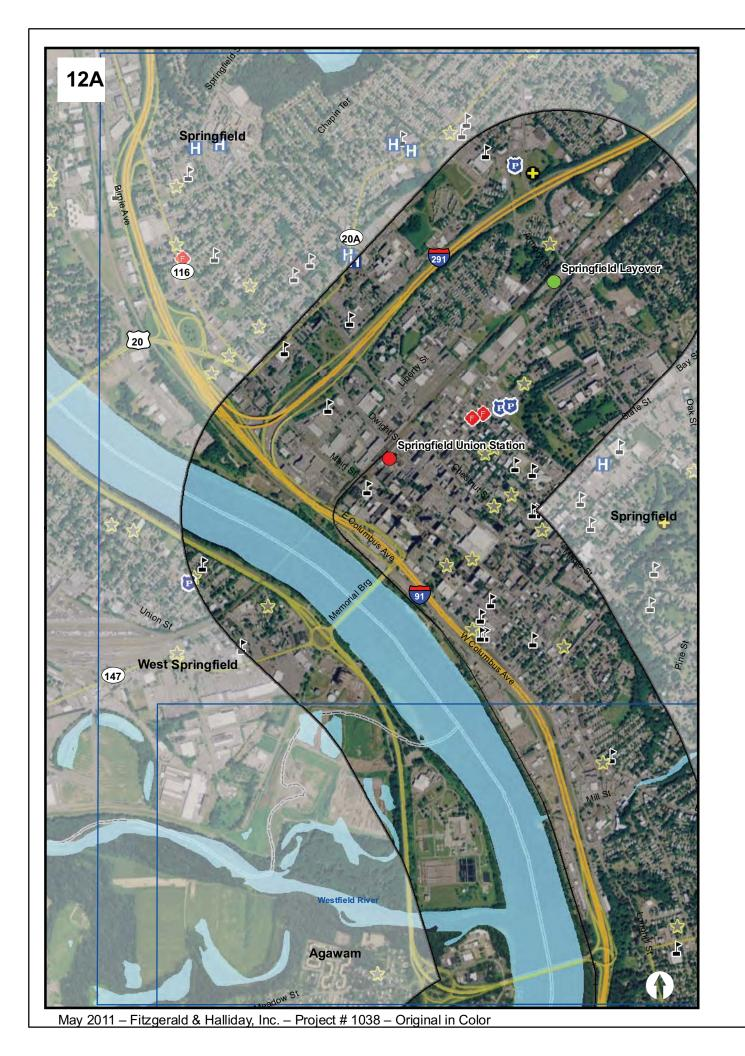
### **Community Facilities**

- Amtrak Stations
- Proposed Station Sites
- Museum
- Library
- Schools
- Religious Institutions
- Hospitals
- Cemetery
- Fire Stations
- Police Department
- Park and Ride
- Preserved Open Space
- Recreation
- Cemetery
- Uncategorized
- State Forest
- Wildlife Area or Sanctuary
- Other DEP Property
- Half-Mile Analysis Area

## DRAFT GRAPHIC SEPTEMBER 1, 2011

0 500 1,000 1,500 2,000 Feet

May 2011 - Fitzgerald & Halliday, Inc. - Project # 1038 - Original in Color



# New Haven - Hartford **Springfield Line** State Project No. 170-2296 WEST SPRING AGAWAM **Community Facilities** Amtrak Stations Proposed Station Sites Museum Library Schools Religious Institutions Hospitals Cemetery Fire Stations Police Department Park and Ride Preserved Open Space Recreation Cemetery Uncategorized State Forest Wildlife Area or Sanctuary Other DEP Property Half-Mile Analysis Area **DRAFT GRAPHIC SEPTEMBER 1, 2011** 0 500 1,000 1,500 2,000 Feet