

Springfield Line State Project No. 170-2296

East Haven

Hamden

Farmland Soils

Amtrak Stations

Proposed Station Sites

Prime Farmland Soils

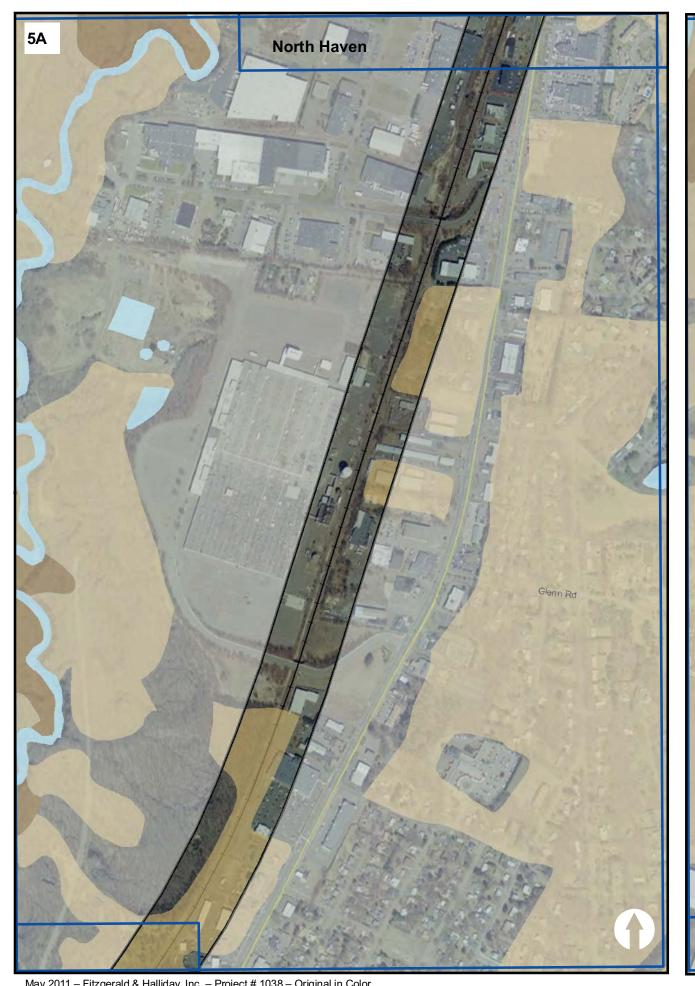
State Wide Important Soils

Farmland of Unique Importance

250-Foot Analysis Area

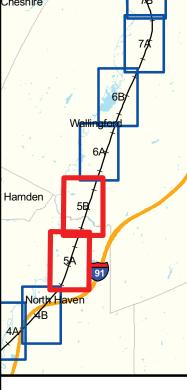
DRAFT GRAPHIC SEPTEMBER 1, 2011

250 500 750 1,000 Feet





New Haven - Hartford Springfield Line State Project No. 170-2296 Cheshire





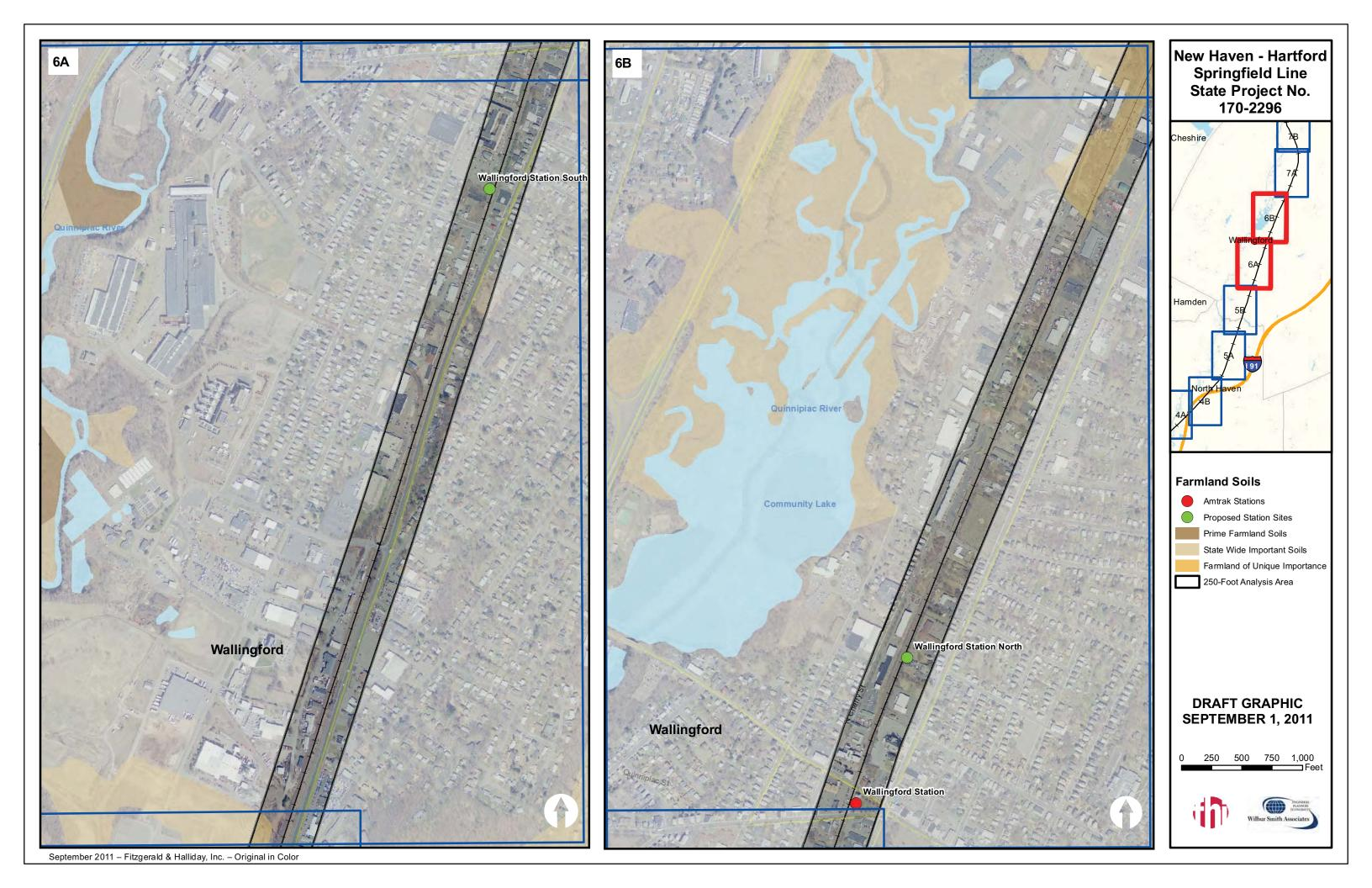
Farmland Soils

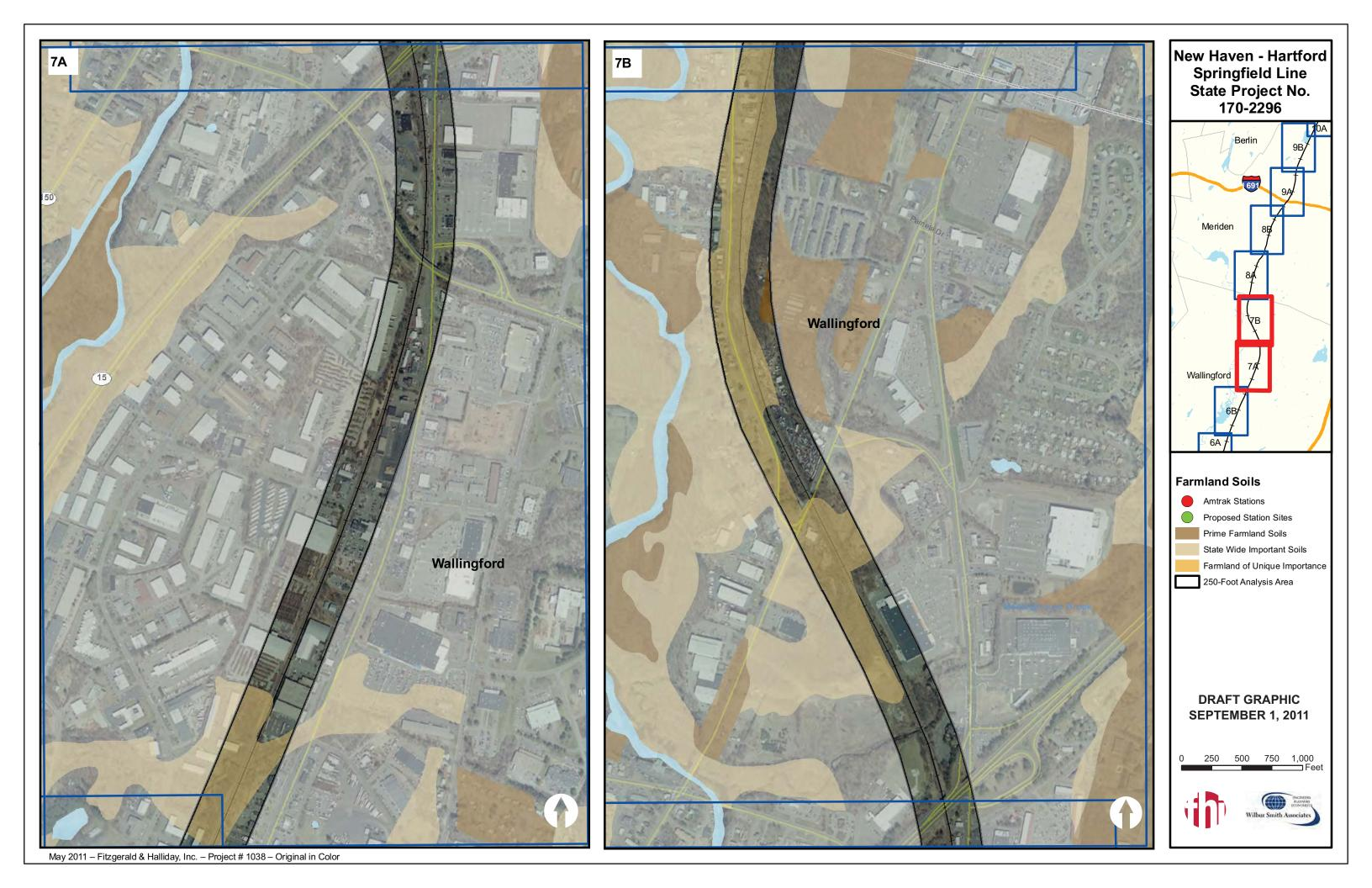
DRAFT GRAPHIC **SEPTEMBER 1, 2011** 250 500 750 1,000 Feet

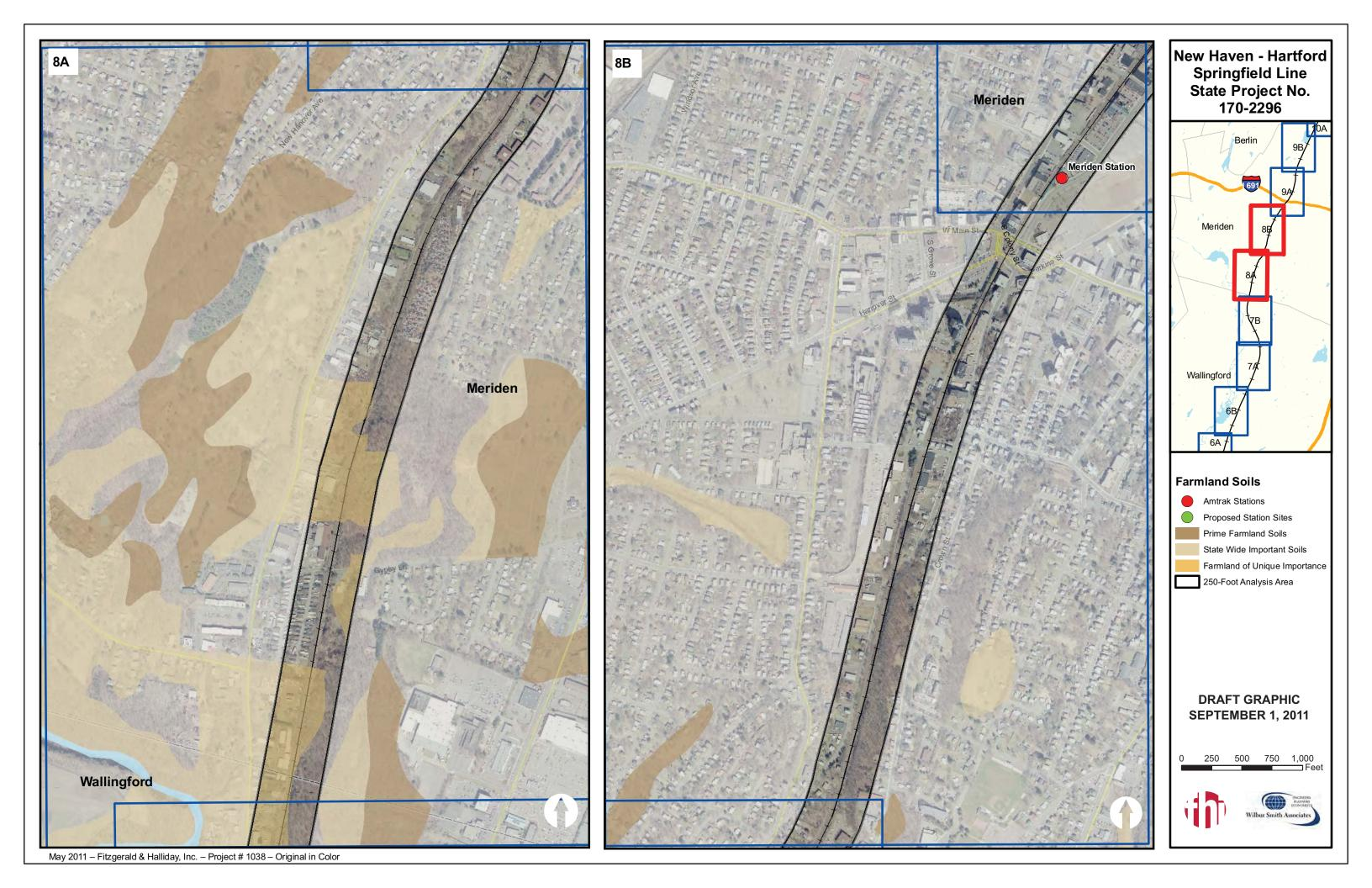


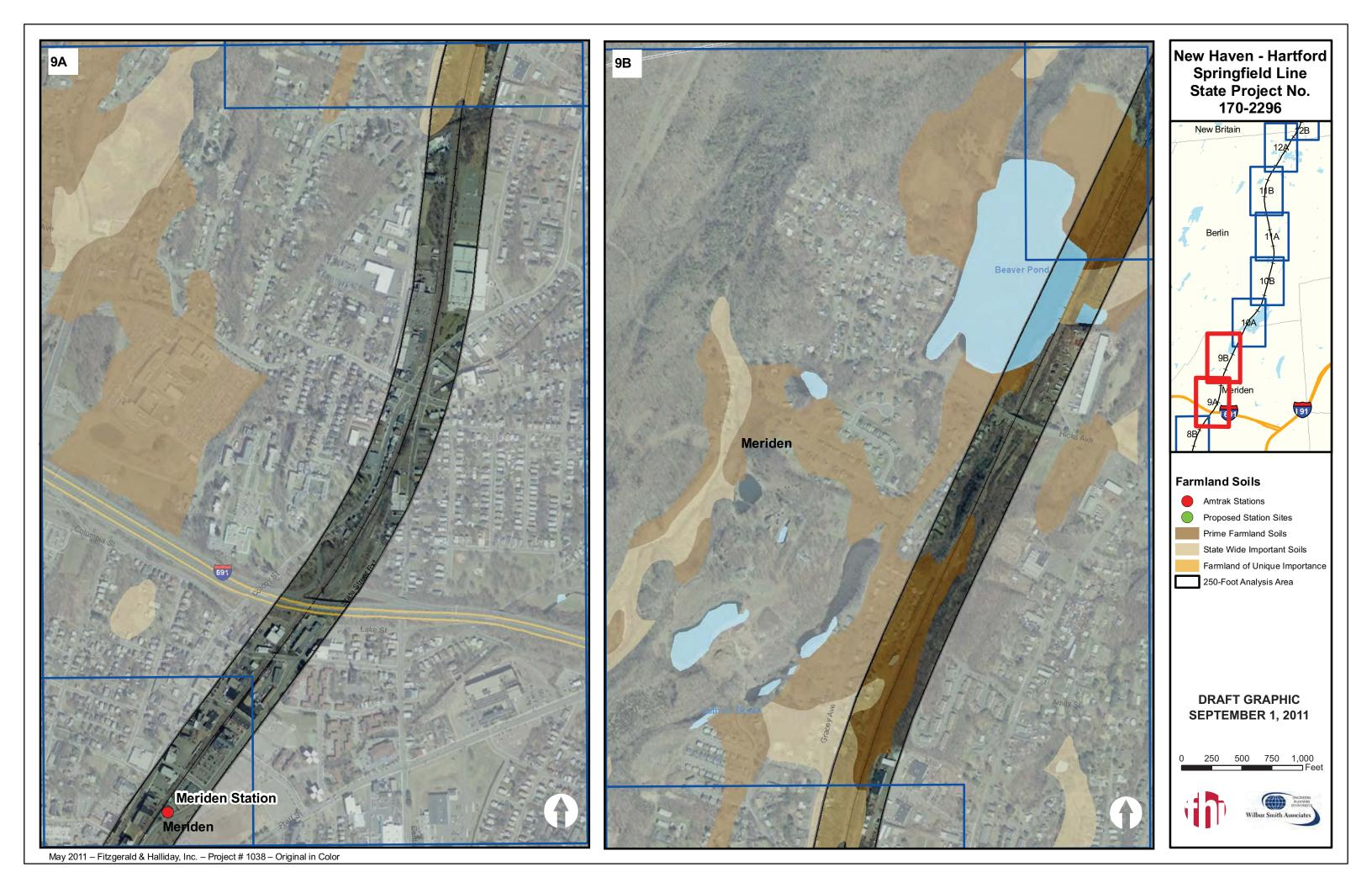


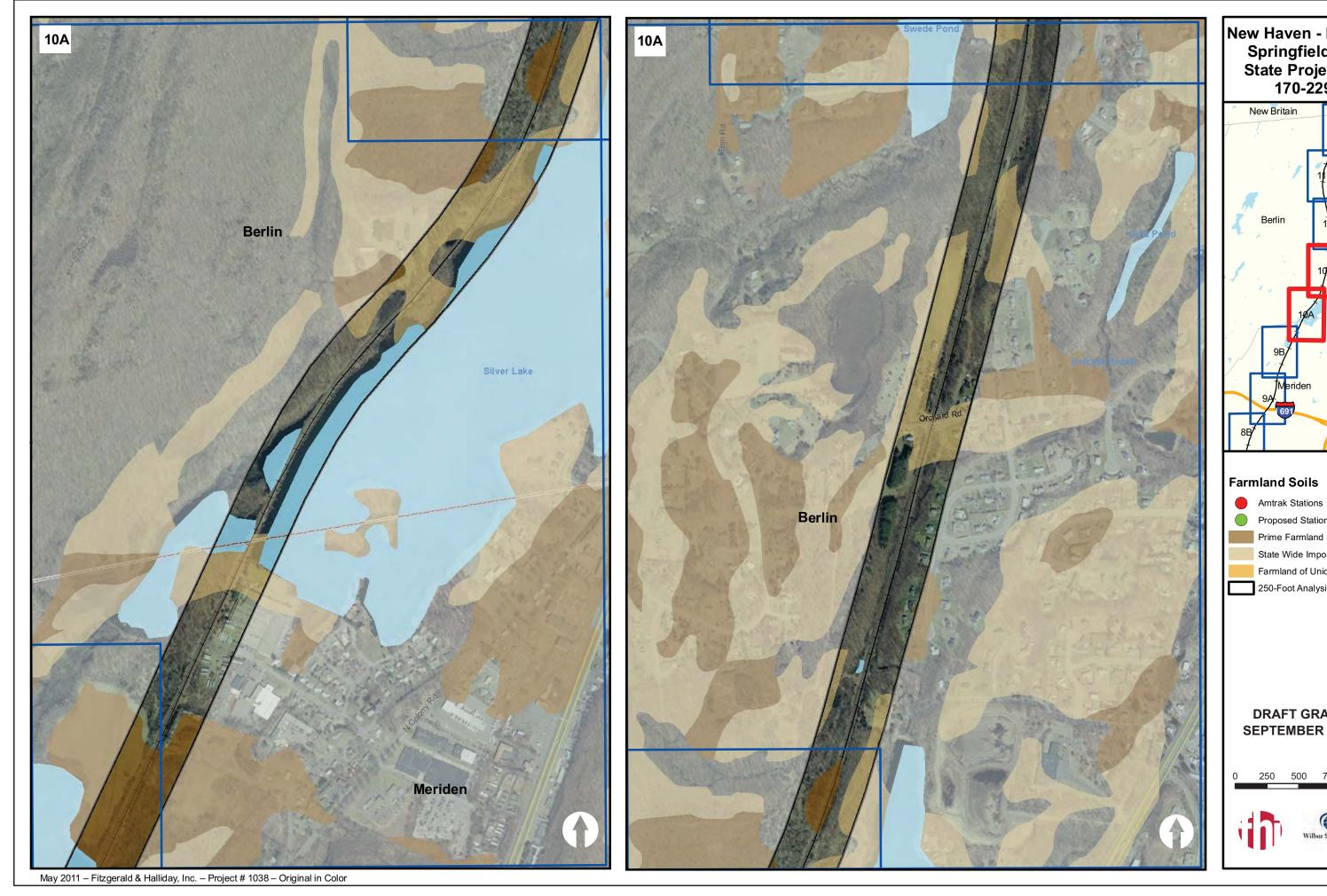
May 2011 - Fitzgerald & Halliday, Inc. - Project # 1038 - Original in Color



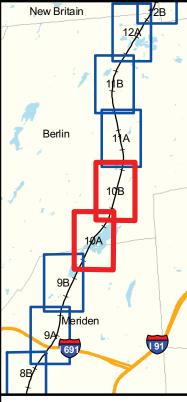












Farmland Soils

Proposed Station Sites Prime Farmland Soils

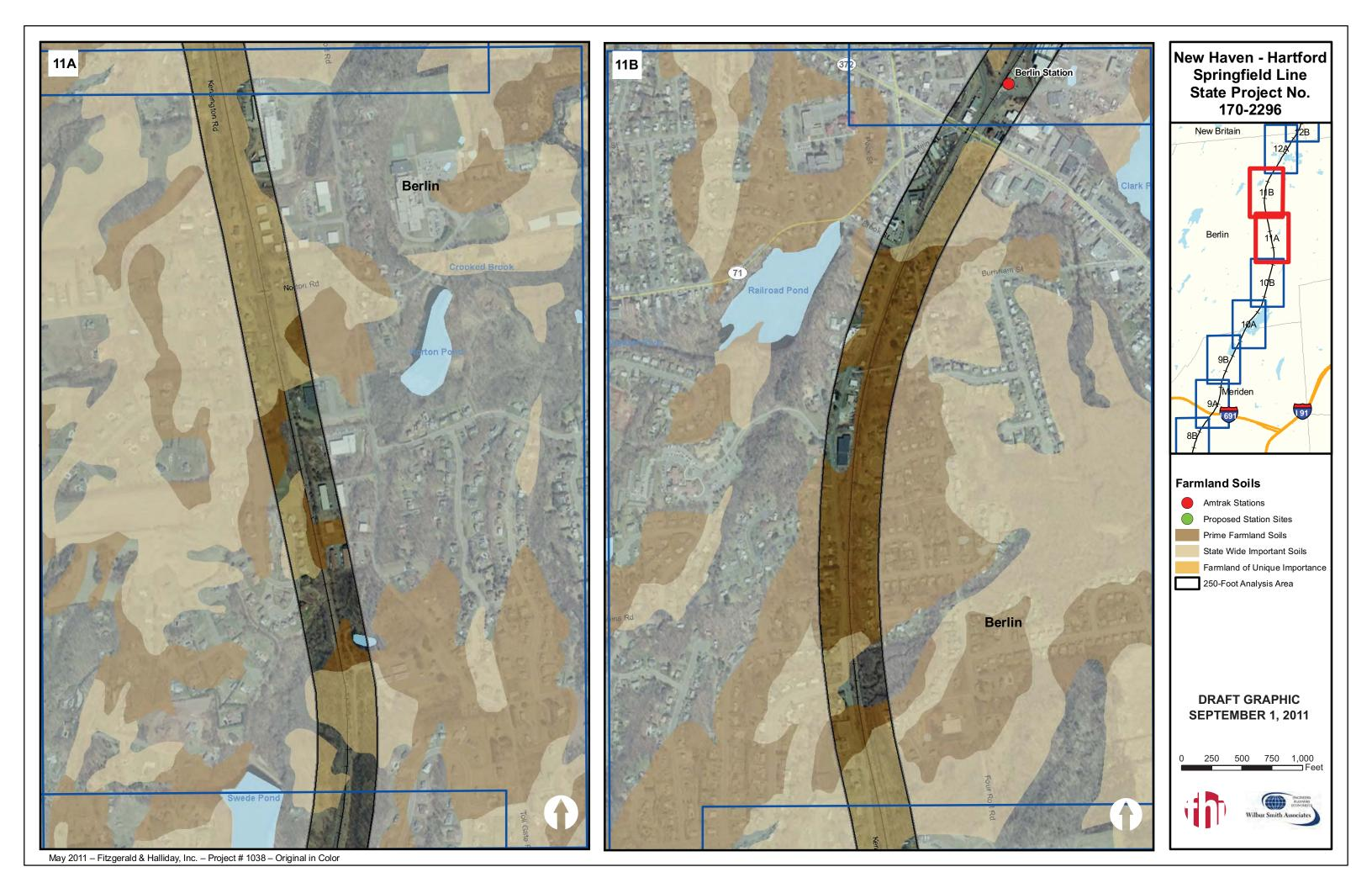
State Wide Important Soils

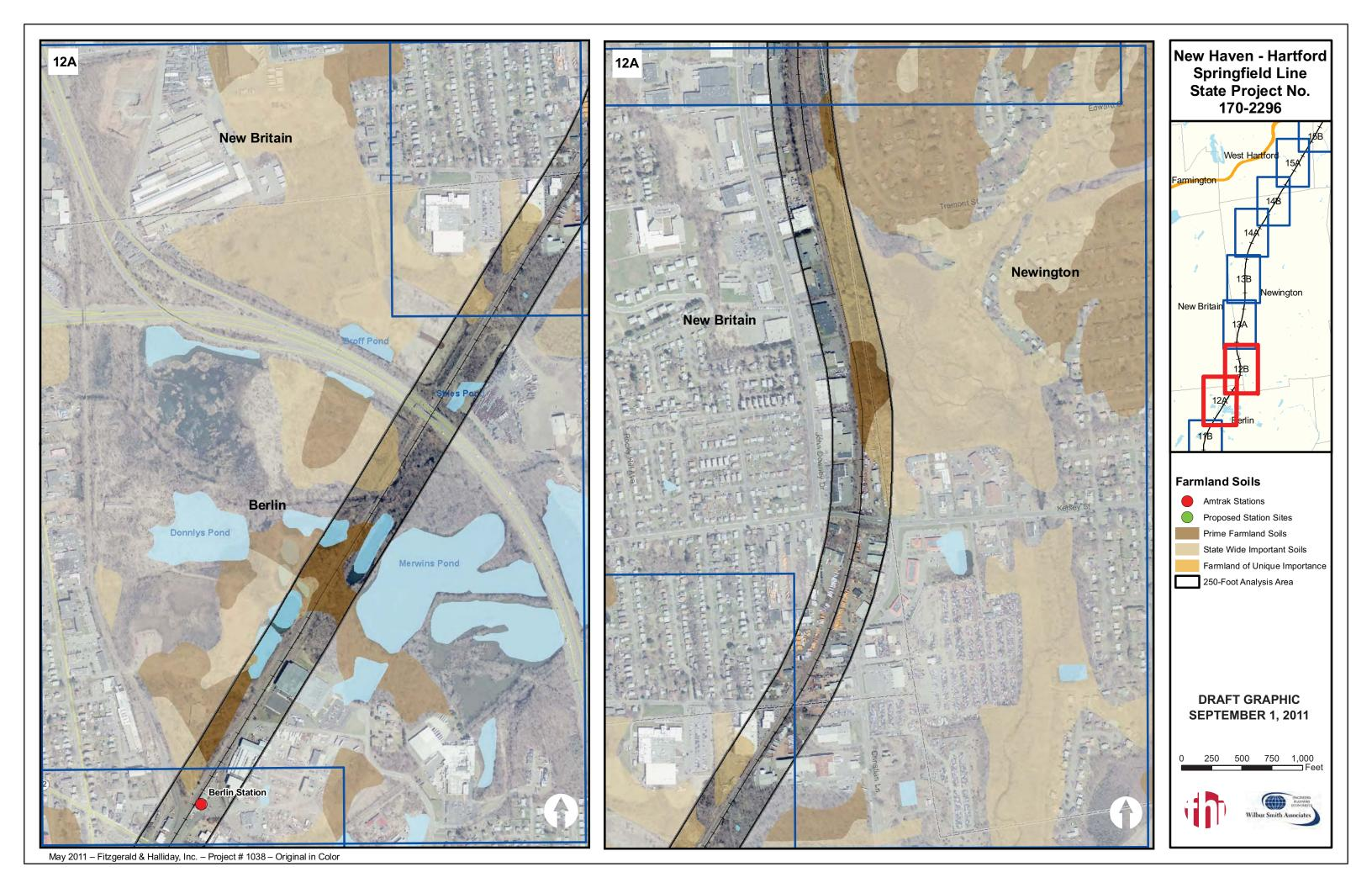
Farmland of Unique Importance 250-Foot Analysis Area

DRAFT GRAPHIC **SEPTEMBER 1, 2011**

250 500 750 1,000 Feet











Springfield Line State Project No. 170-2296

Farmland Soils

Amtrak Stations

Proposed Station Sites

Prime Farmland Soils

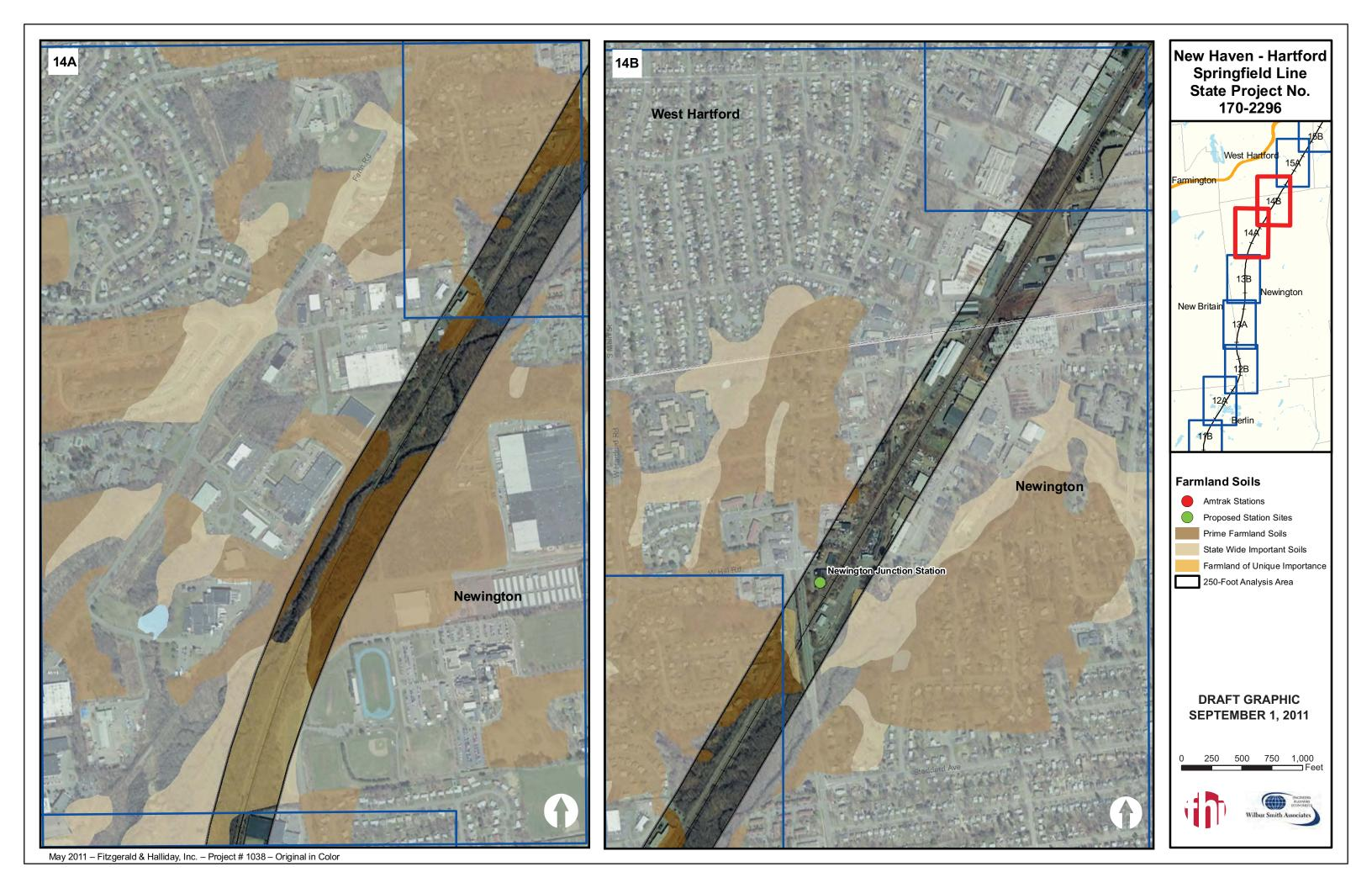
State Wide Important Soils

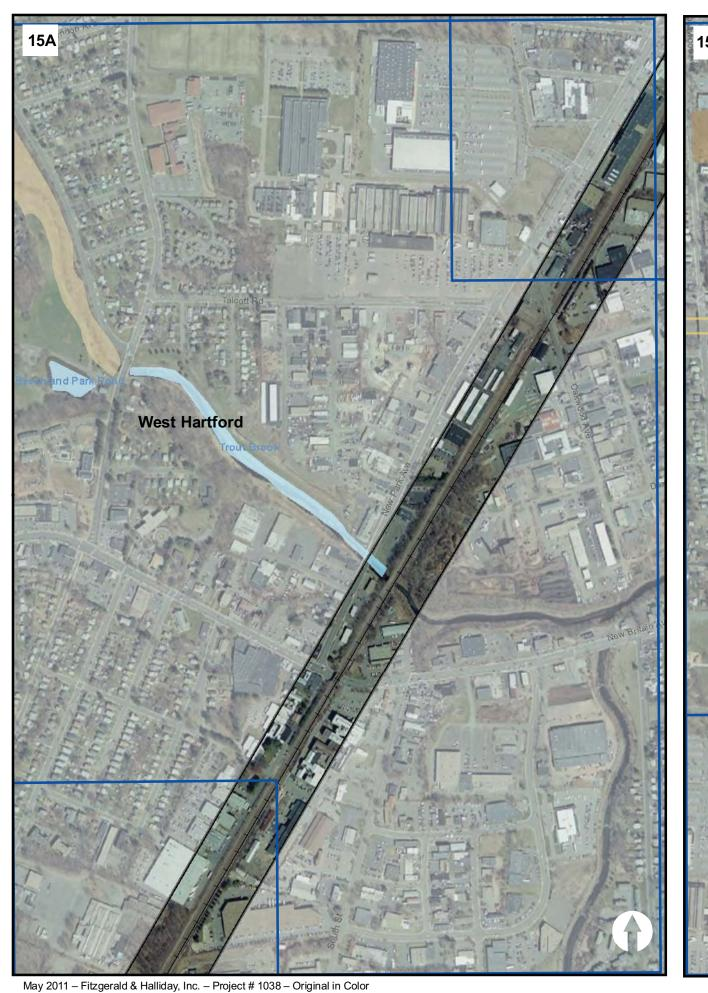
Farmland of Unique Importance

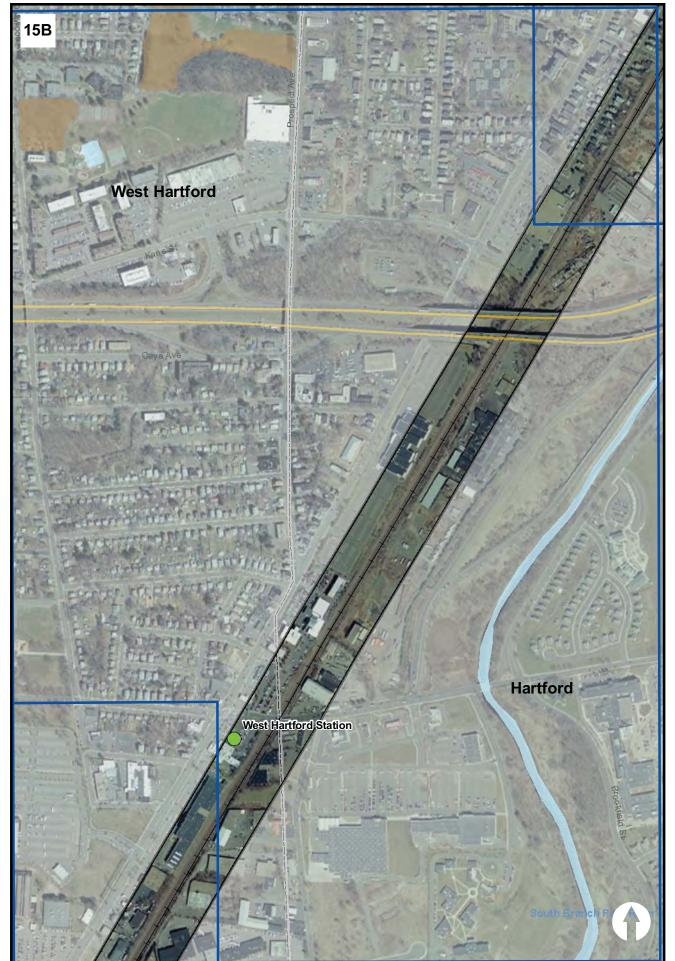
250-Foot Analysis Area

DRAFT GRAPHIC SEPTEMBER 1, 2011

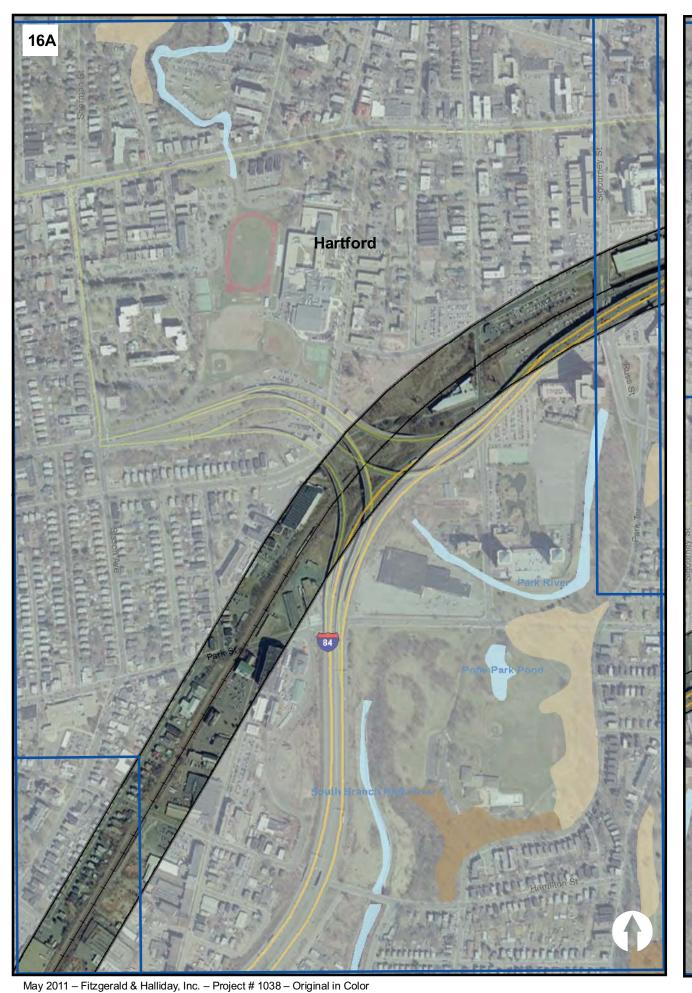
250 500 750 1,000 Feet

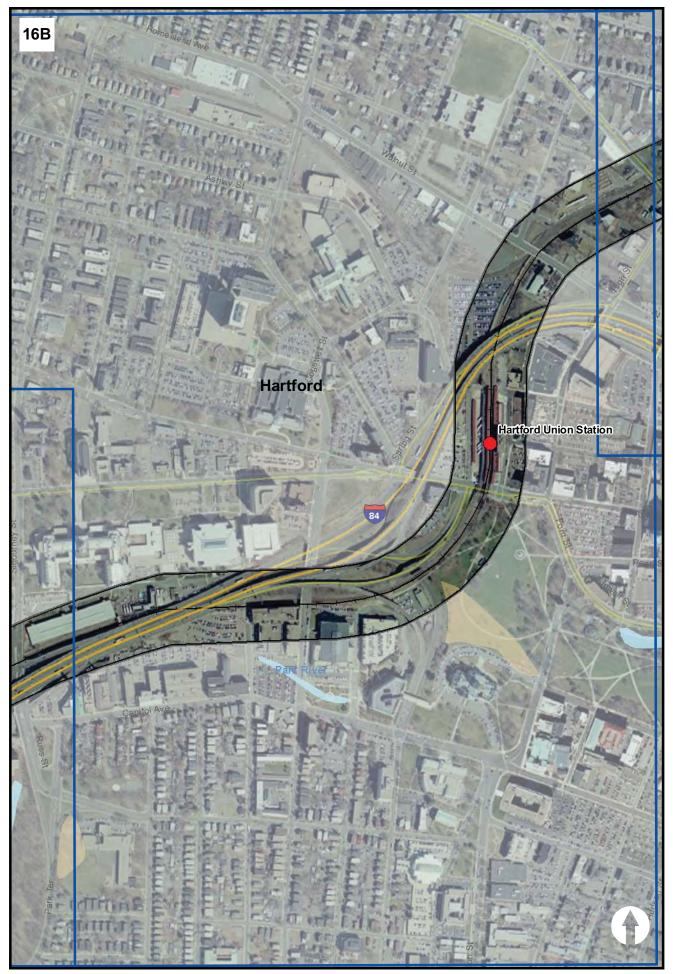






New Haven - Hartford Springfield Line State Project No. 170-2296 Wethersfield **Farmland Soils** Amtrak Stations Proposed Station Sites Prime Farmland Soils State Wide Important Soils Farmland of Unique Importance 250-Foot Analysis Area DRAFT GRAPHIC **SEPTEMBER 1, 2011** 250 500 750 1,000





Springfield Line State Project No. 170-2296

Wethersfield

Farmland Soils

Amtrak Stations

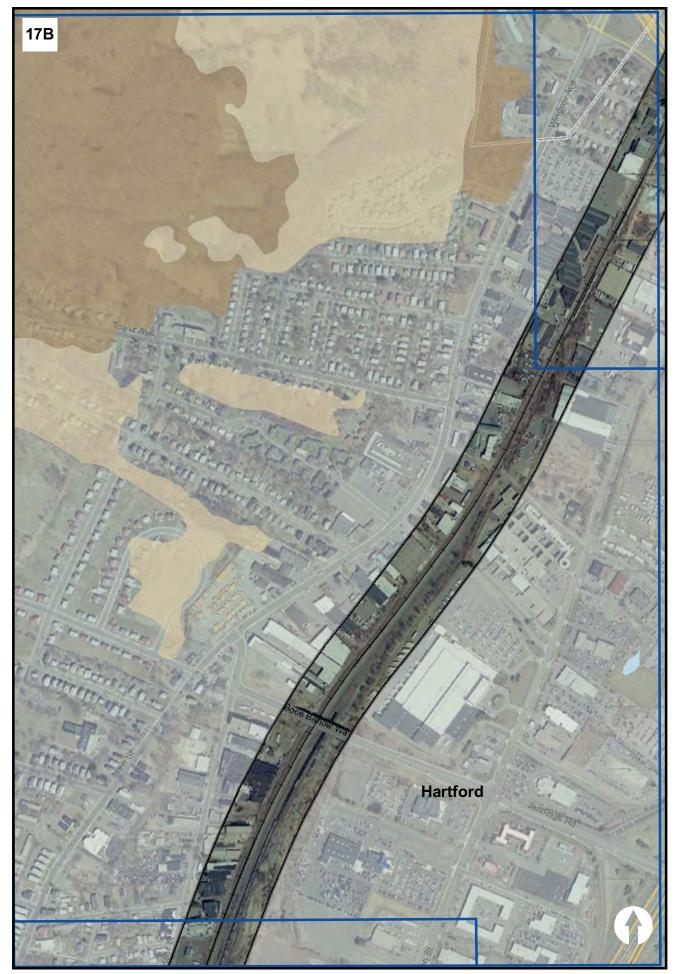
Proposed Station Sites
Prime Farmland Soils
State Wide Important Soils
Farmland of Unique Importance

250-Foot Analysis Area

DRAFT GRAPHIC SEPTEMBER 1, 2011

250 500 750 1,000 Feet





Springfield Line State Project No. 170-2296

East Hartford

Farmland Soils

Amtrak Stations

Proposed Station Sites

Prime Farmland Soils

State Wide Important Soils

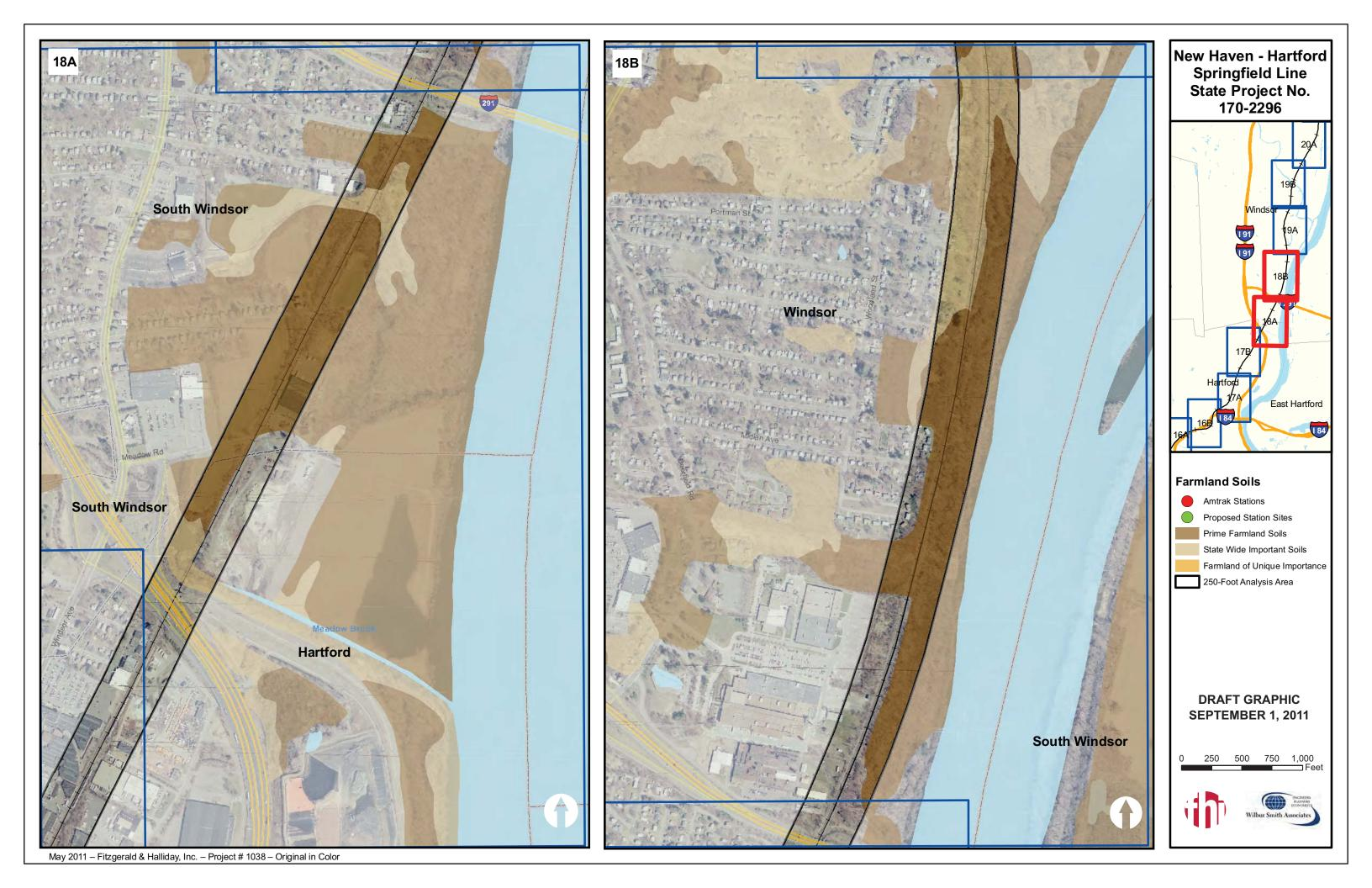
Farmland of Unique Importance

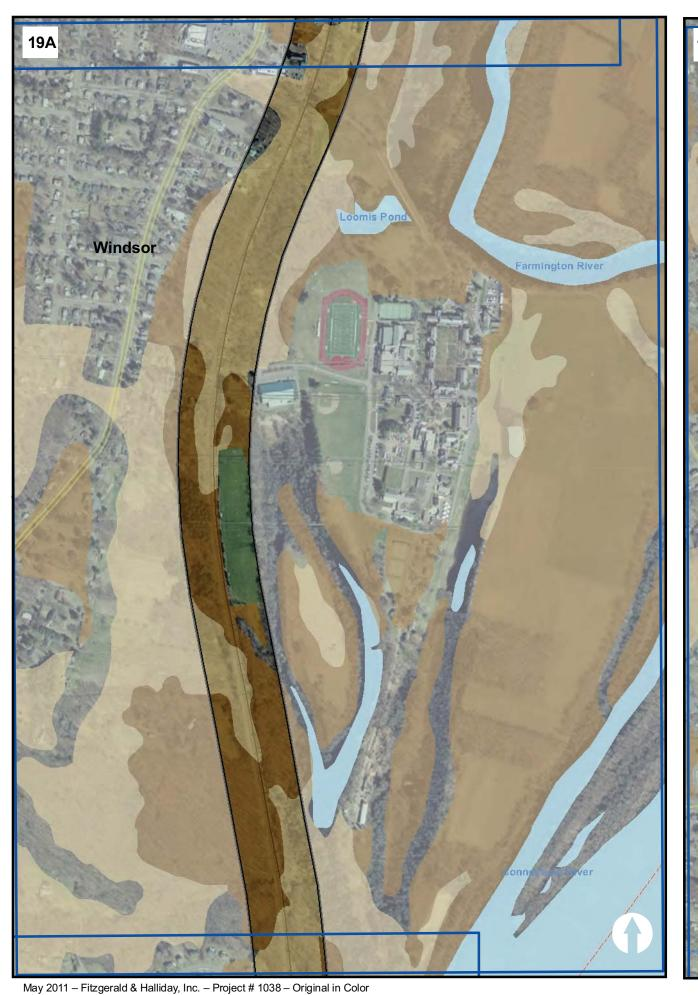
250-Foot Analysis Area

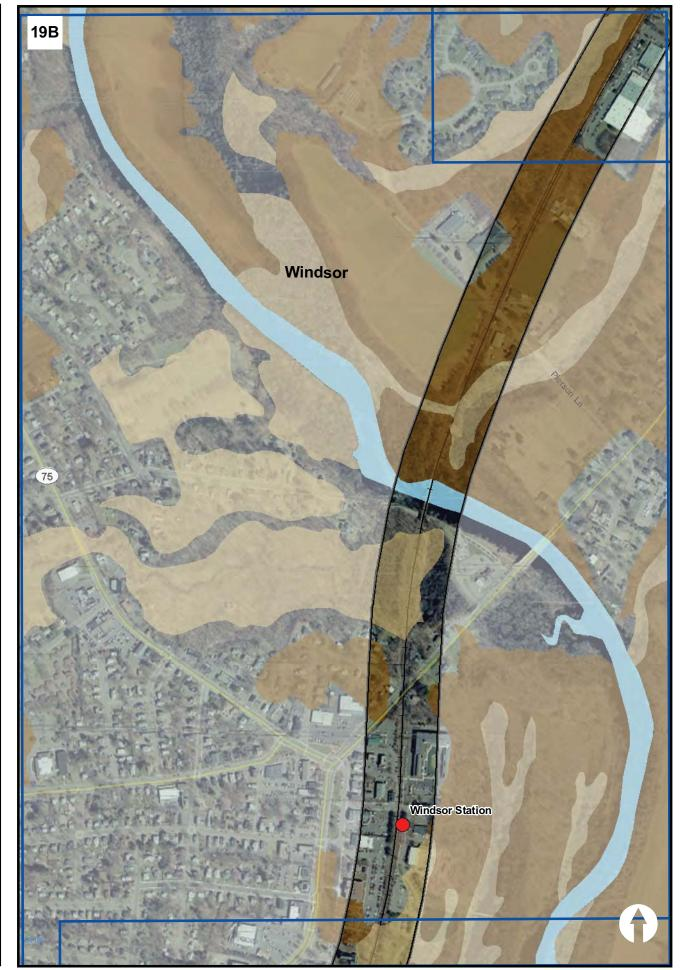
DRAFT GRAPHIC SEPTEMBER 1, 2011

250 500 750 1,000 Feet

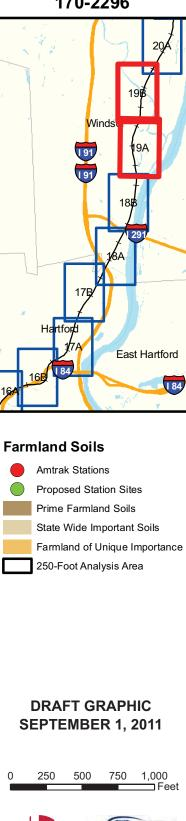
184

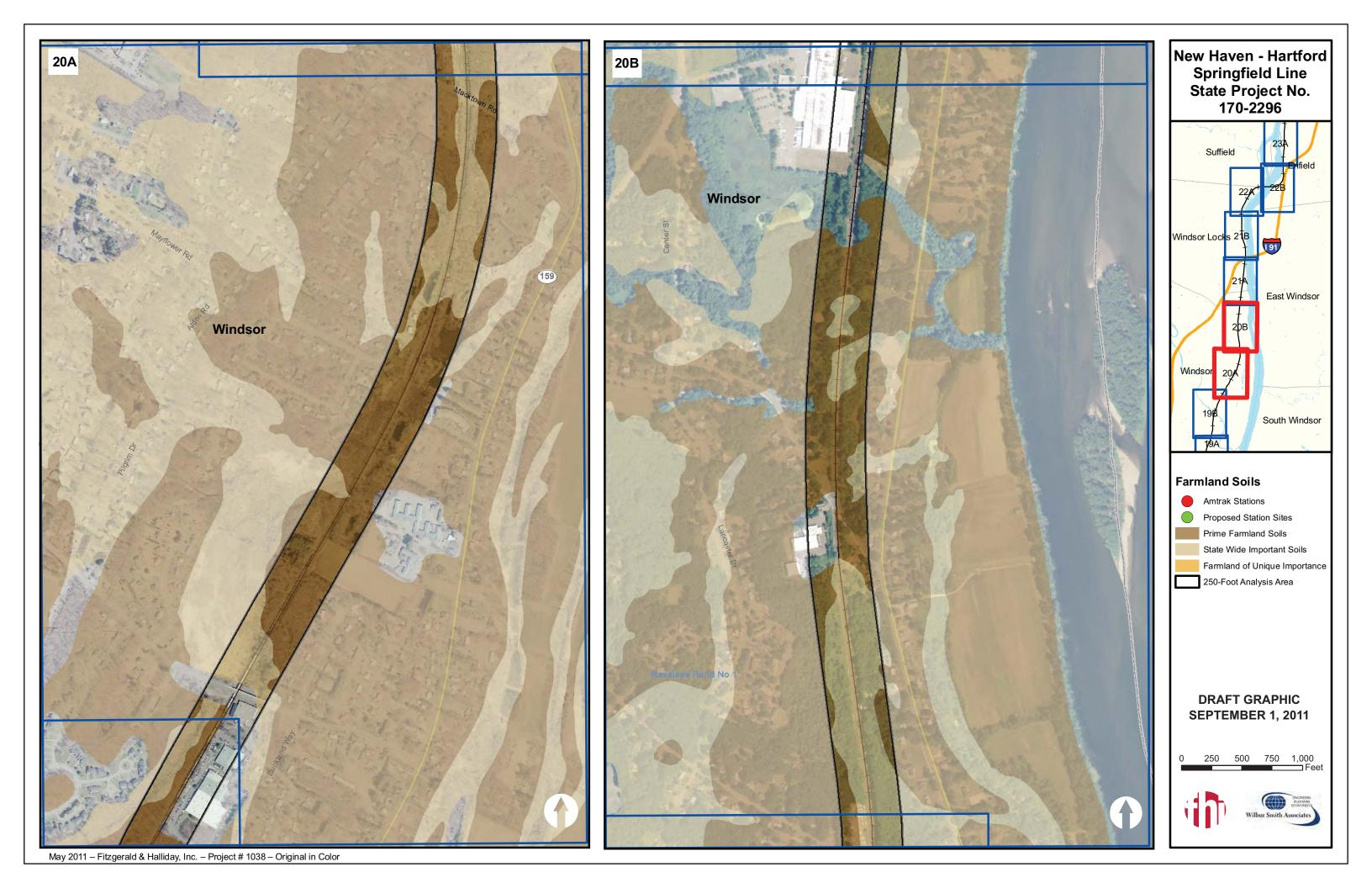


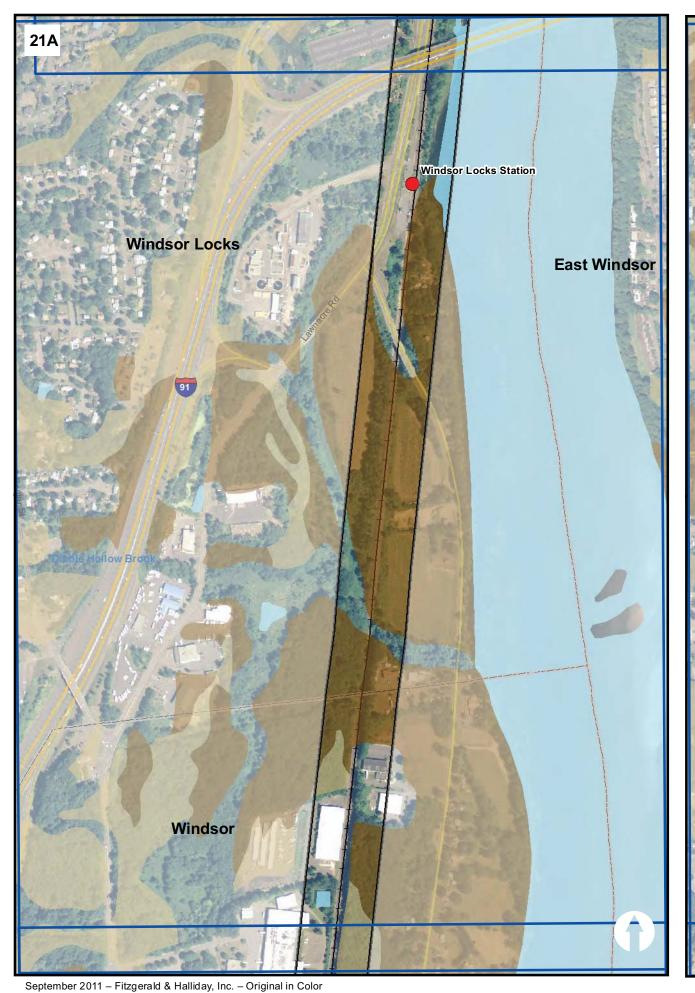


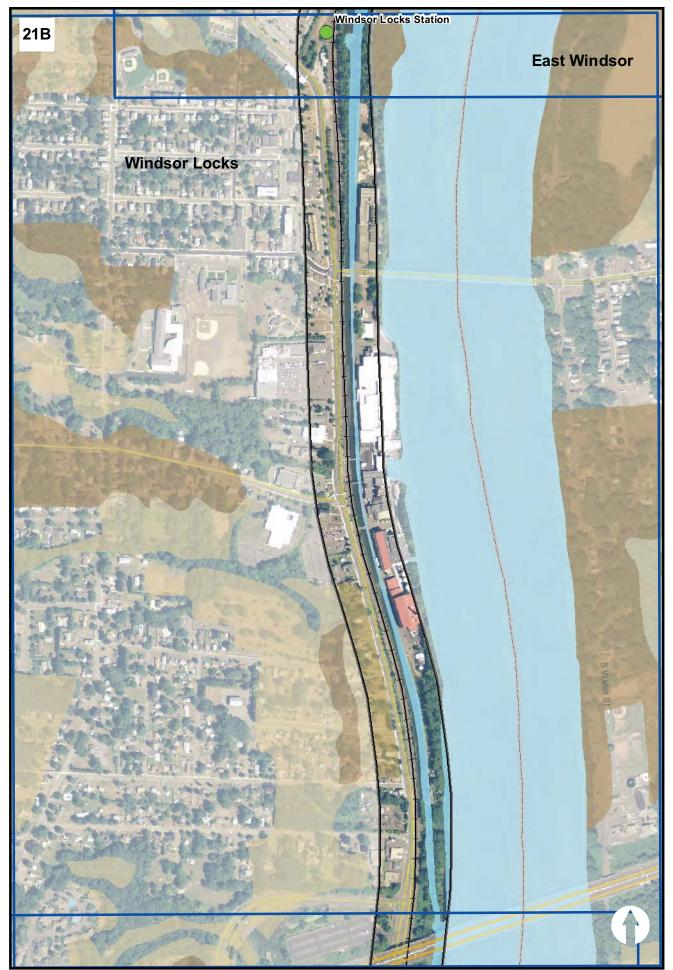


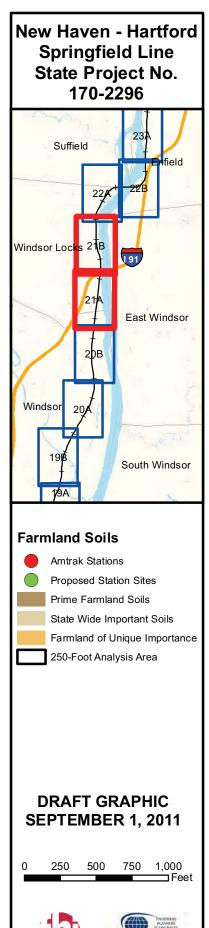
New Haven - Hartford Springfield Line State Project No. 170-2296

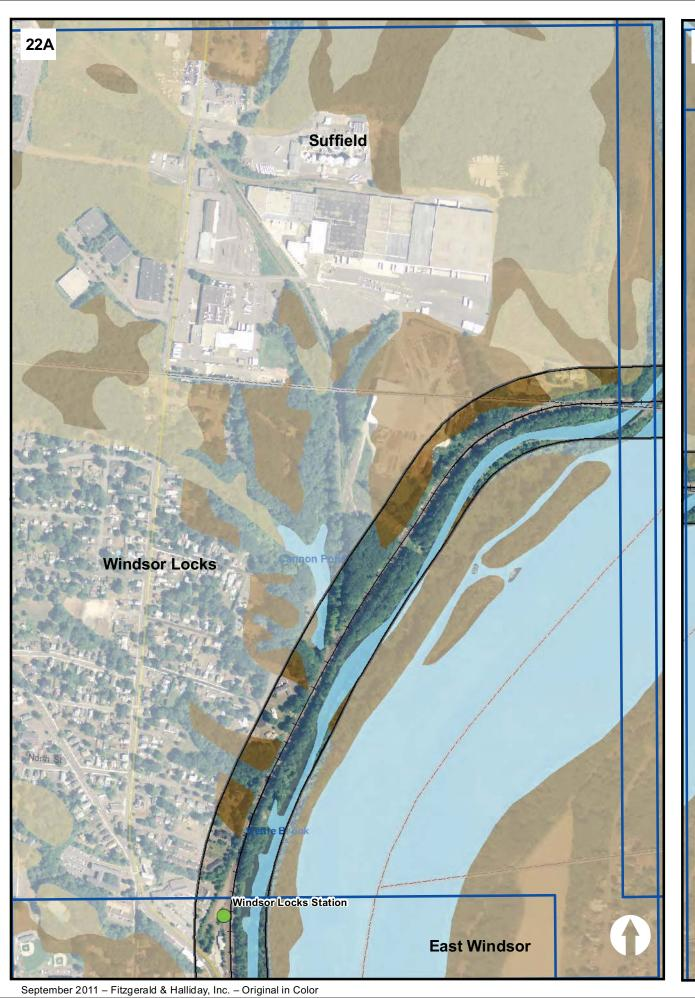


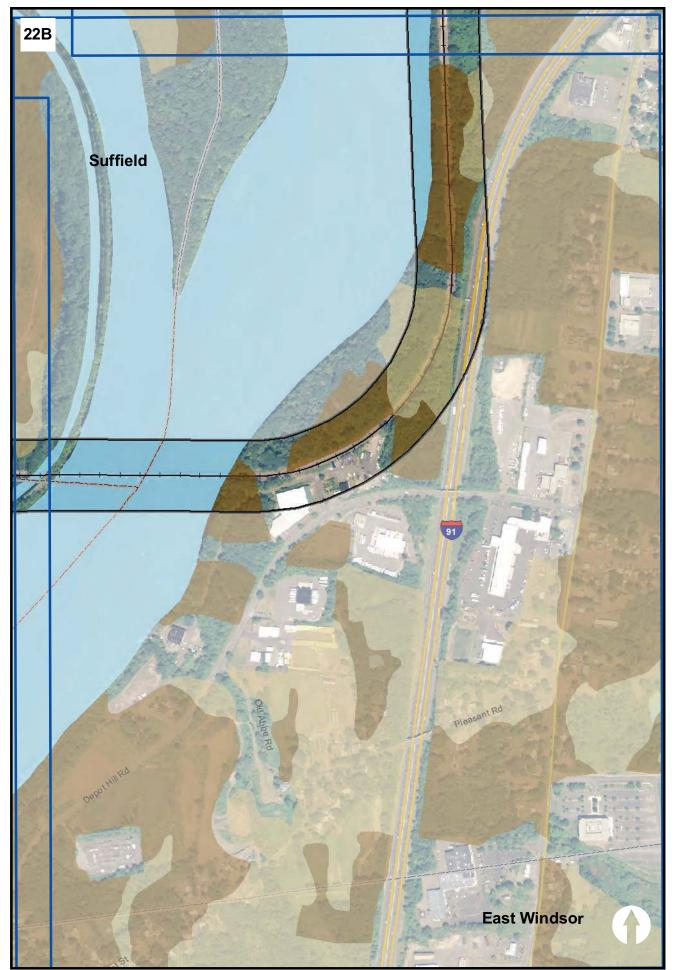


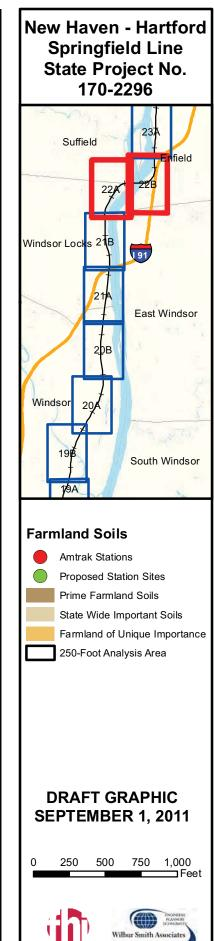


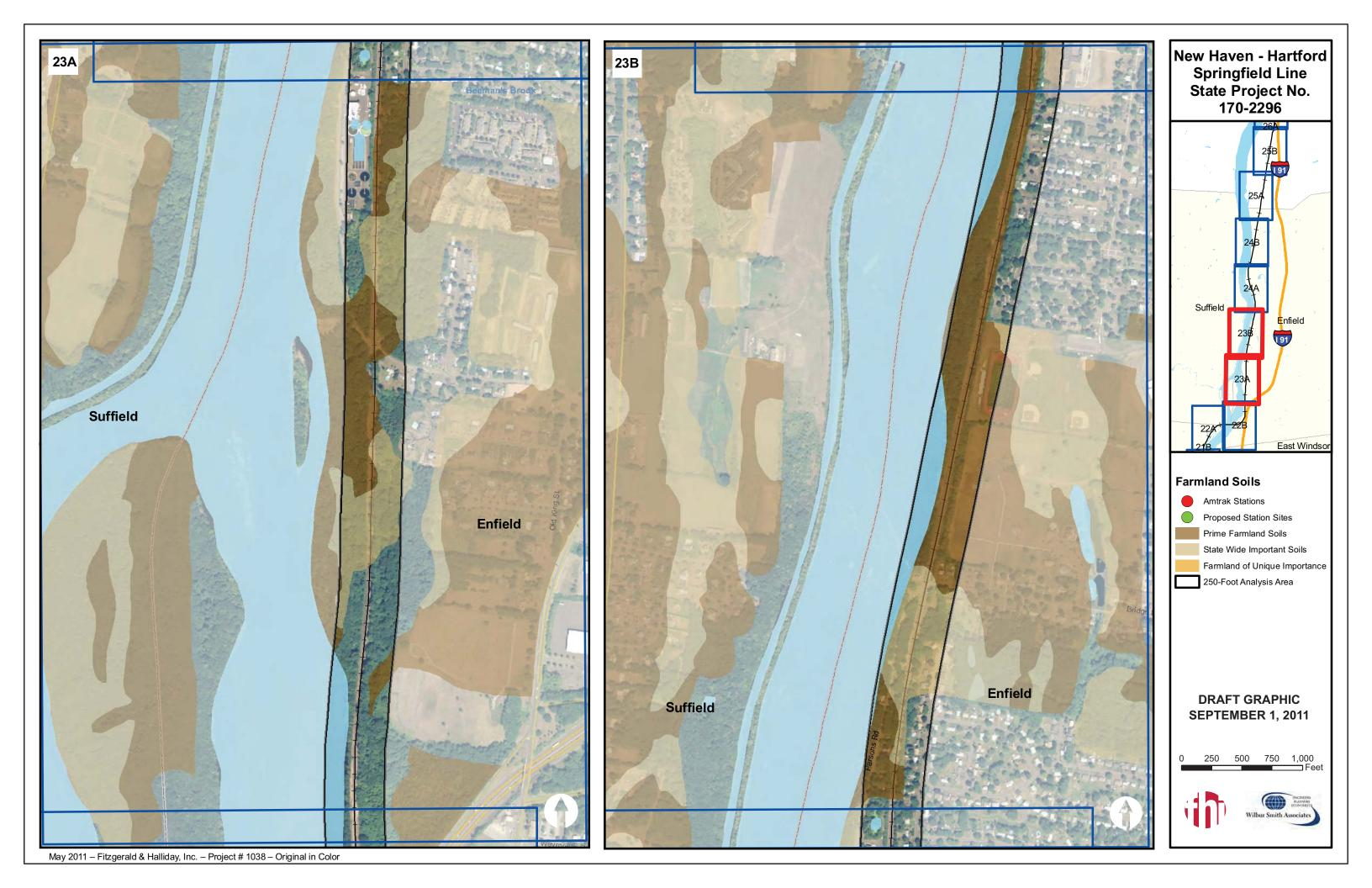


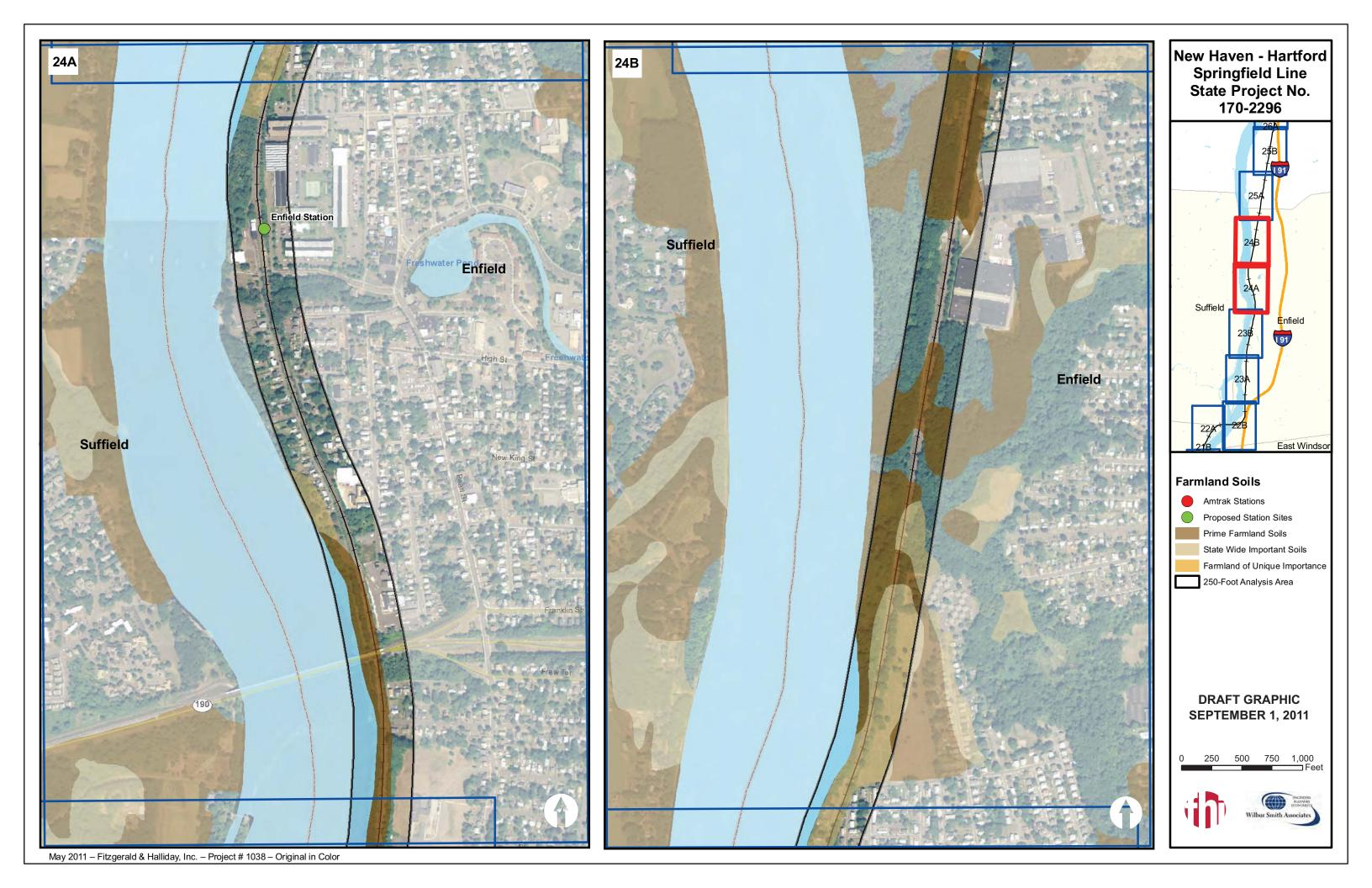


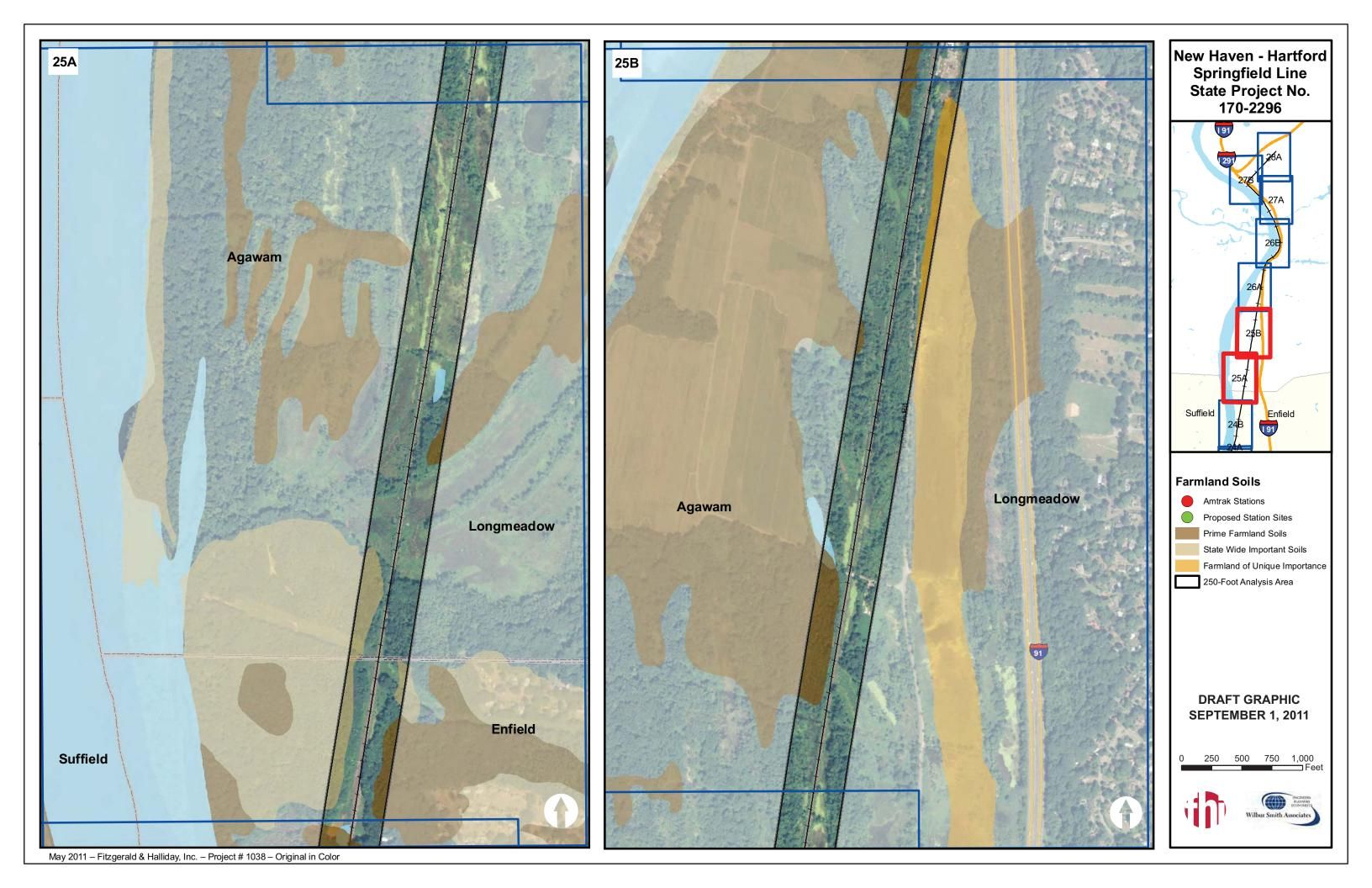


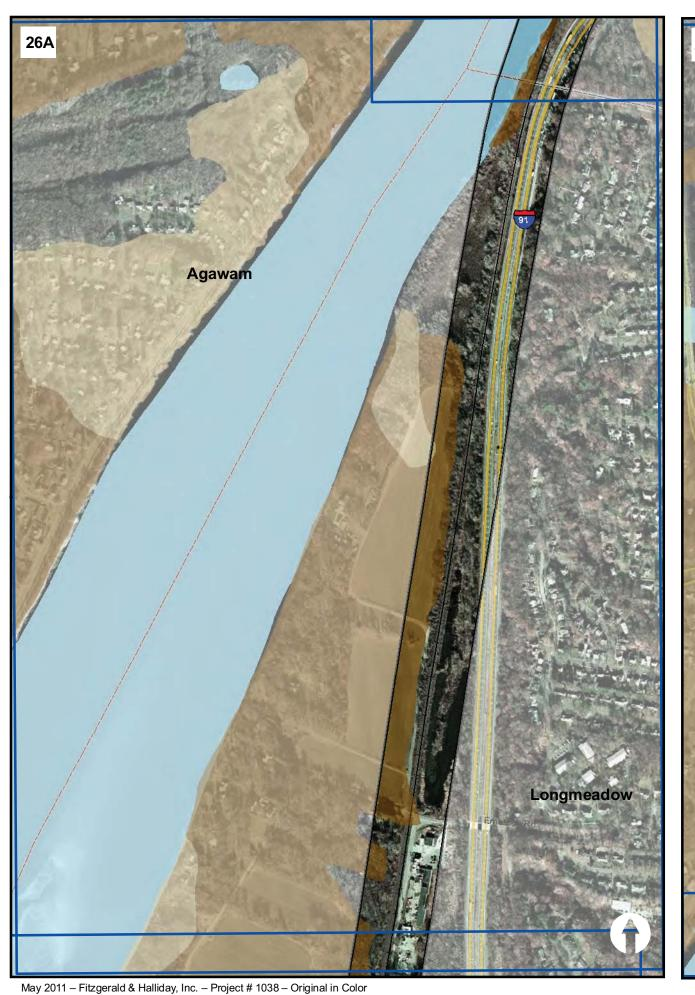


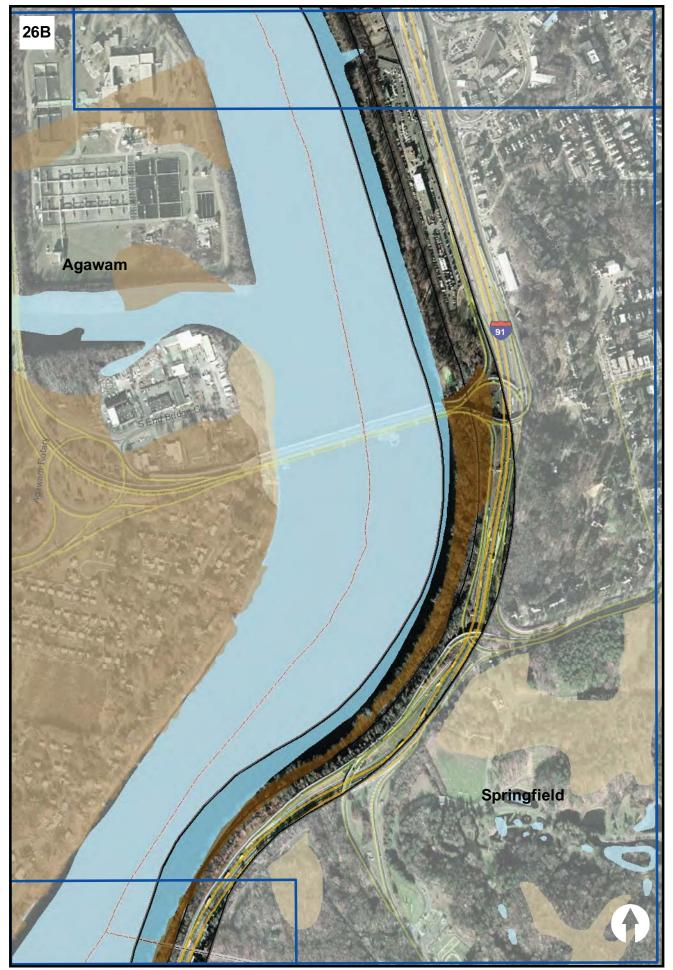




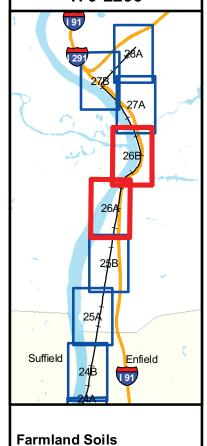








New Haven - Hartford Springfield Line State Project No. 170-2296





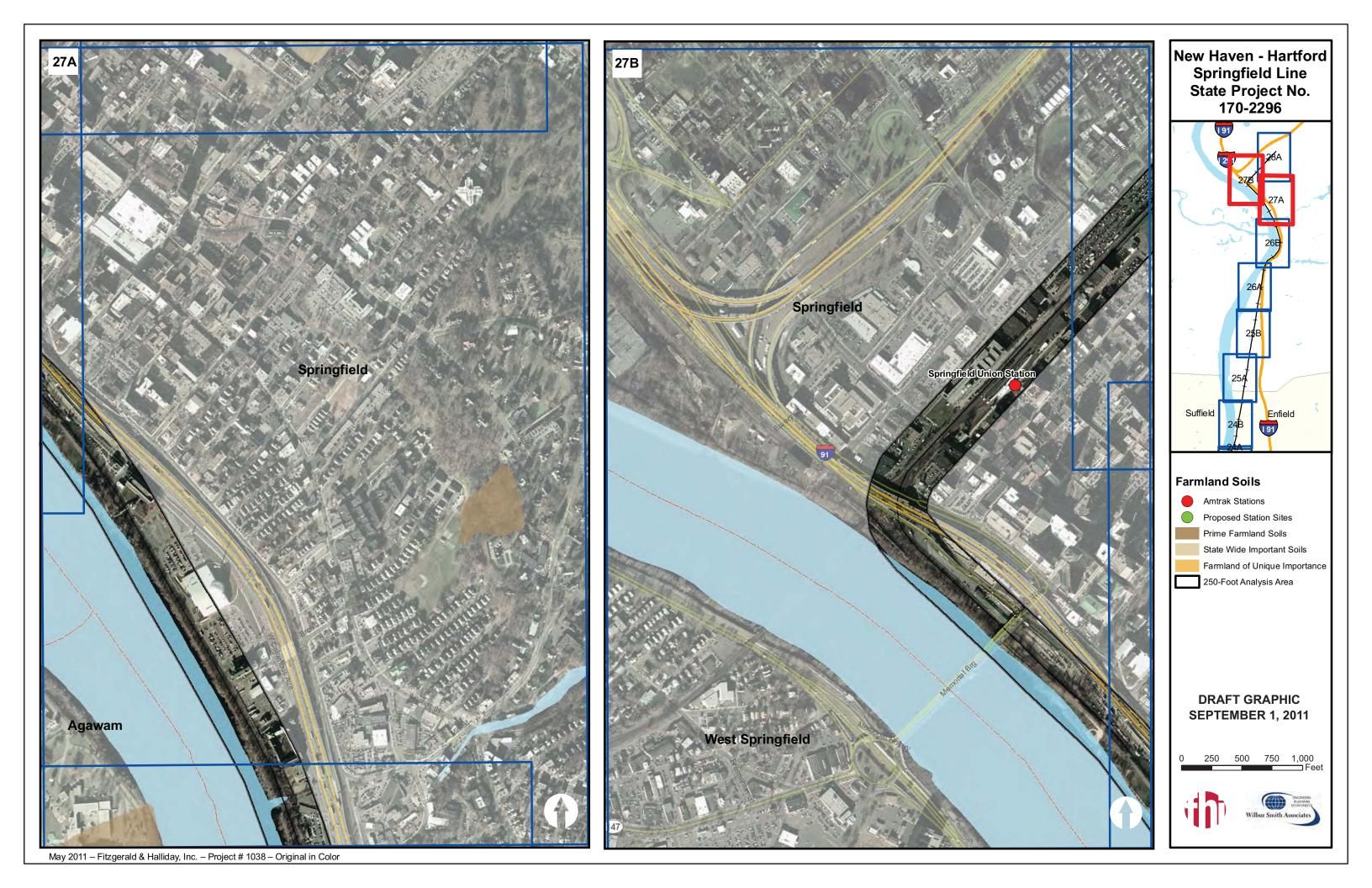


DRAFT GRAPHIC SEPTEMBER 1, 2011

0 250 500 750 1,000 Feet









New Haven - Hartford Springfield Line State Project No. 170-2296 **Farmland Soils** Amtrak Stations Proposed Station Sites Prime Farmland Soils State Wide Important Soils Farmland of Unique Importance 250-Foot Analysis Area DRAFT GRAPHIC **SEPTEMBER 1, 2011** 250 500 750 1,000 Feet