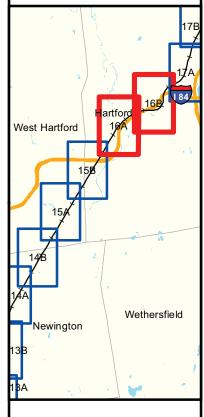


New Haven - Hartford Springfield Line State Project No. 170-2296



FEMA Q3 Flood Maps and Stream Channel Encroachment Lines

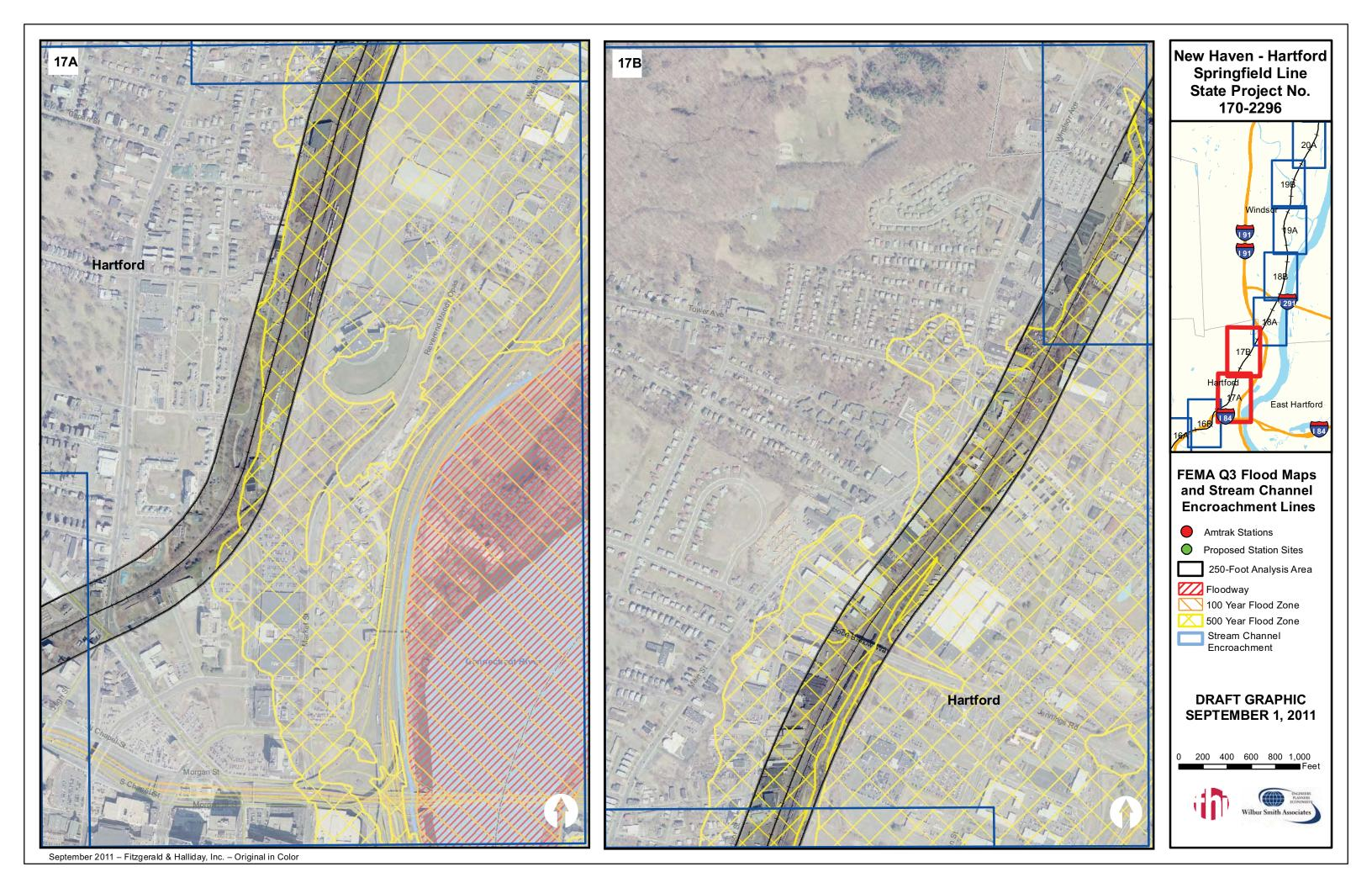
- Amtrak Stations
- Proposed Station Sites
- 250-Foot Analysis Area
- Floodway
- 100 Year Flood Zone
- 500 Year Flood Zone
- Stream Channel Encroachment

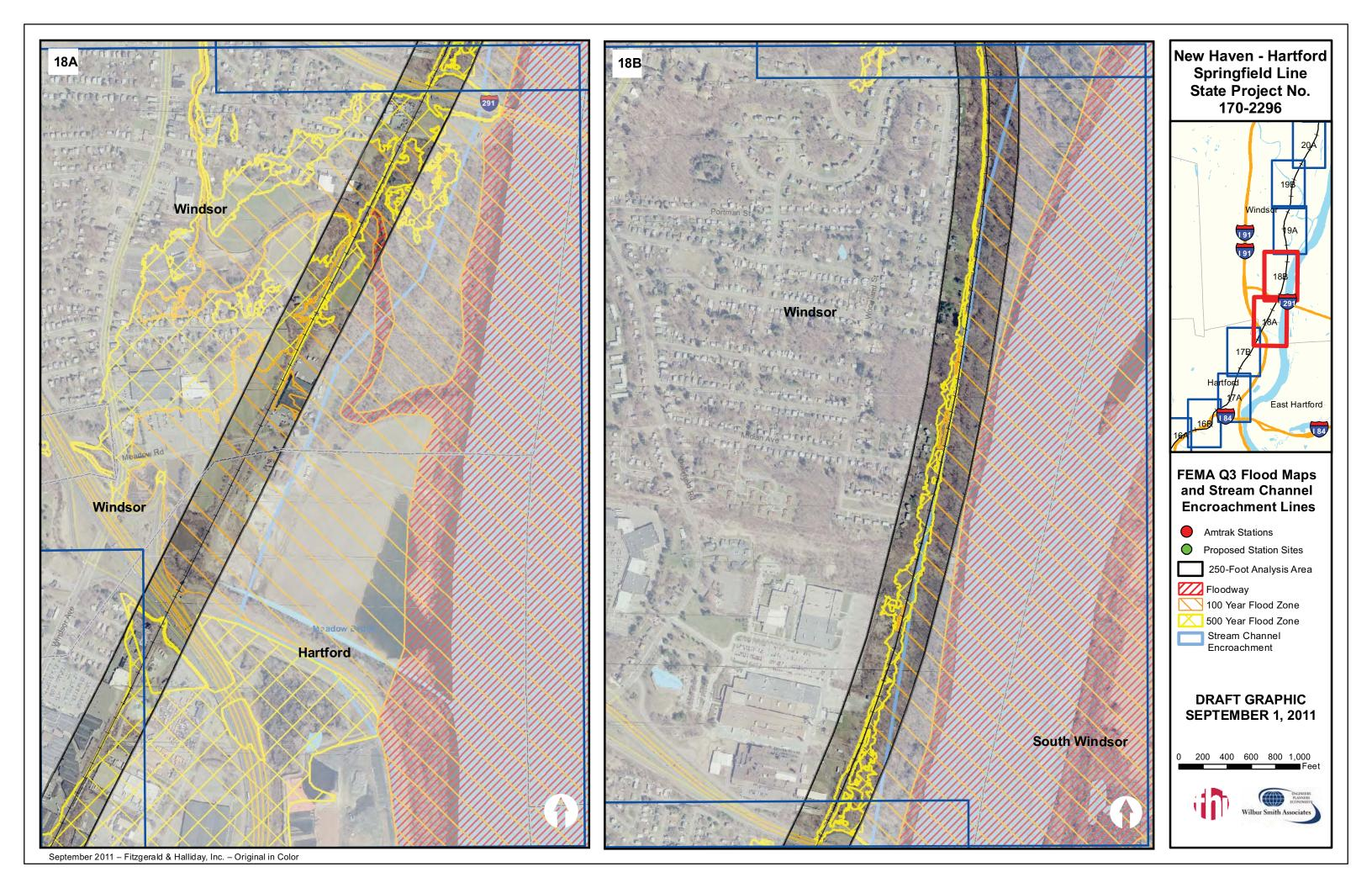
DRAFT GRAPHIC SEPTEMBER 1, 2011

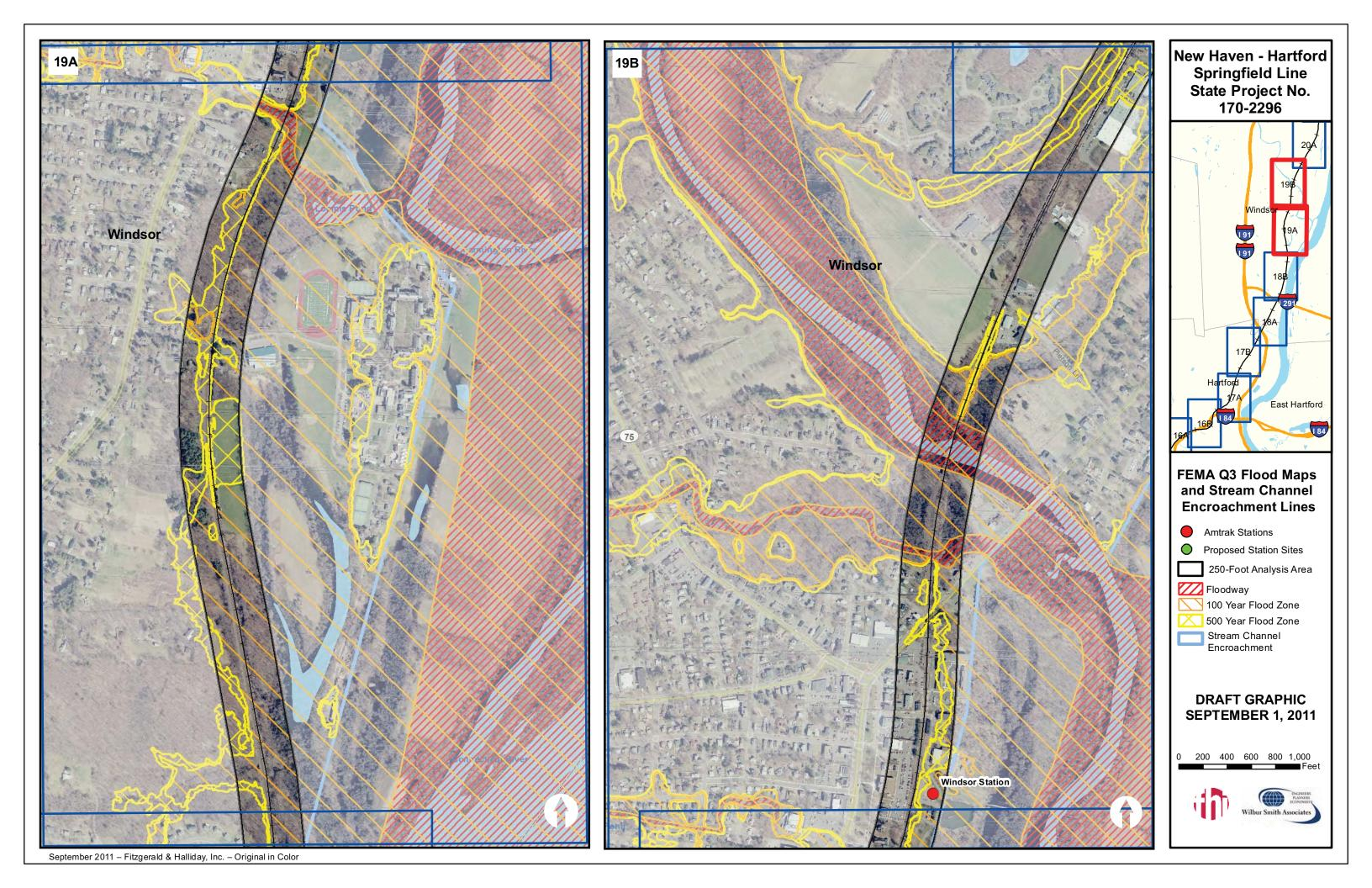
0 200 400 600 800 1,000 Feet

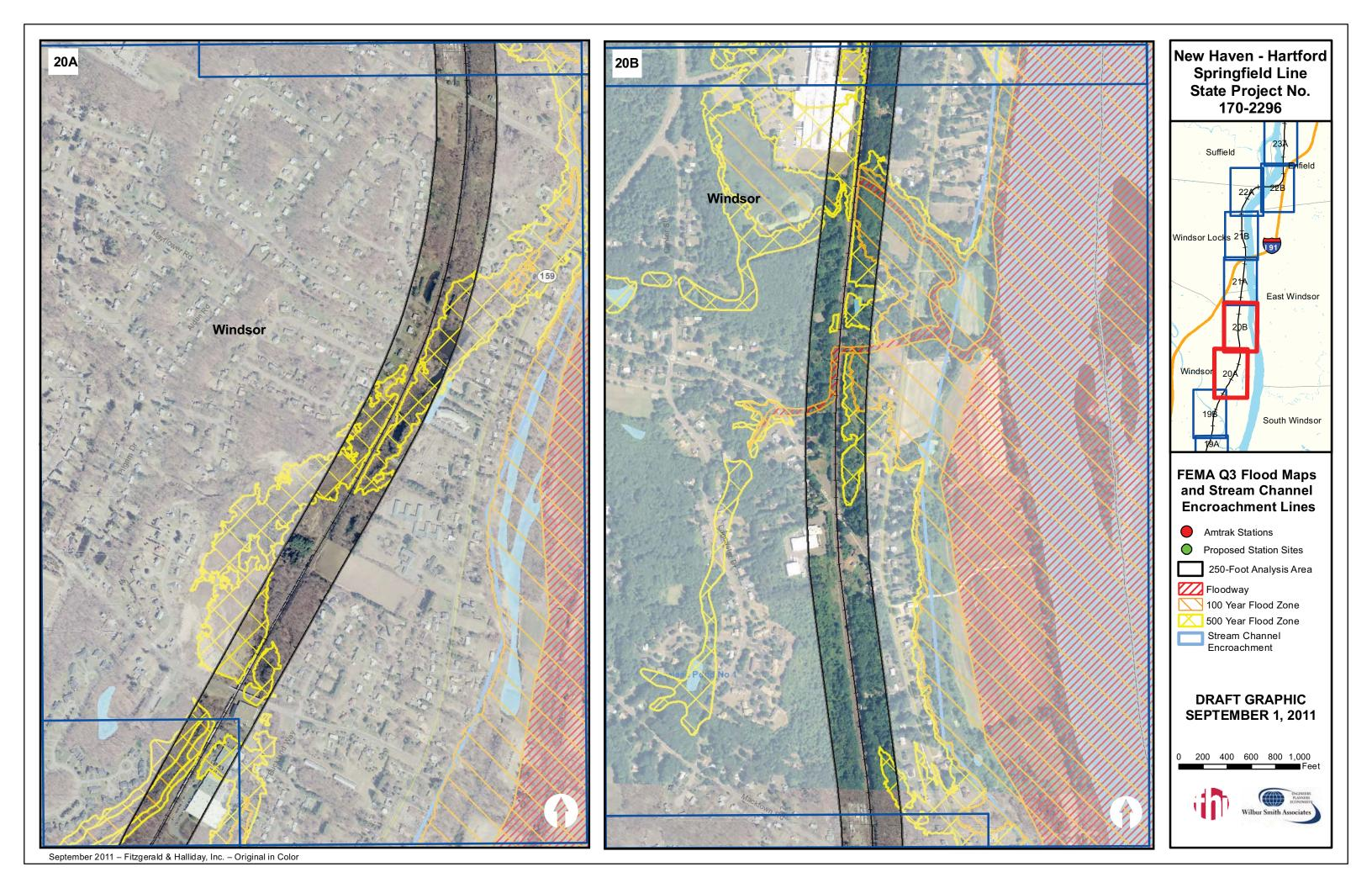


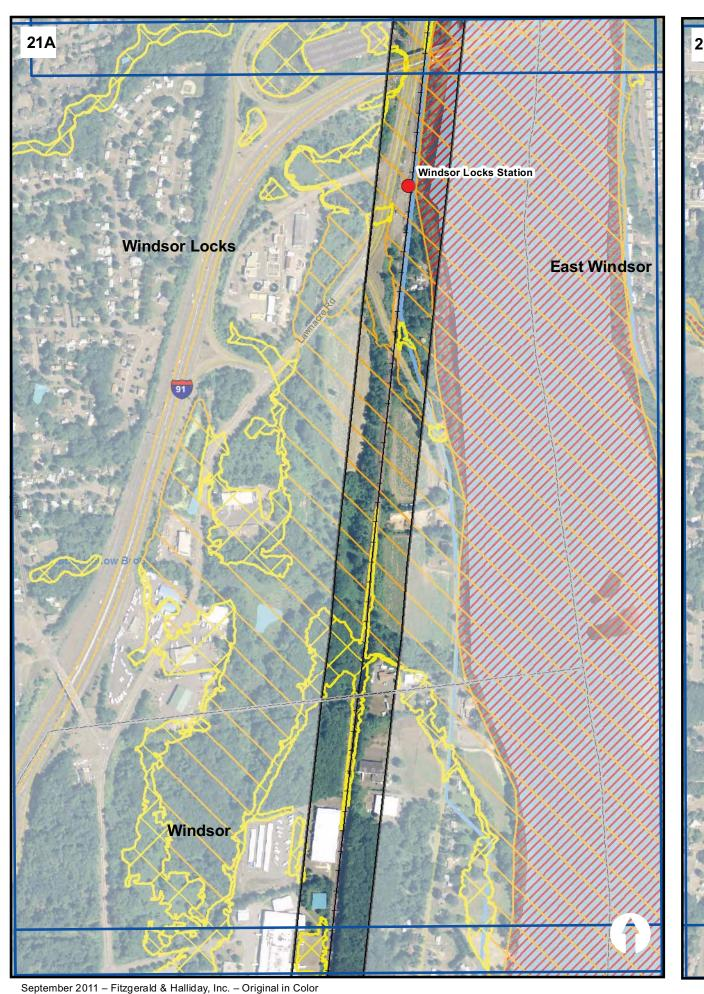


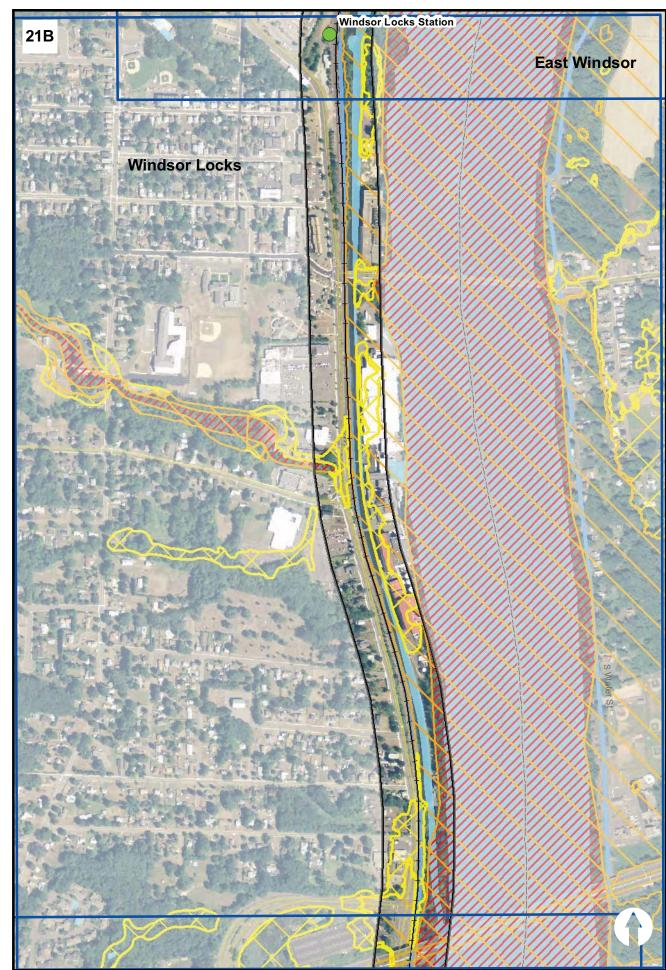


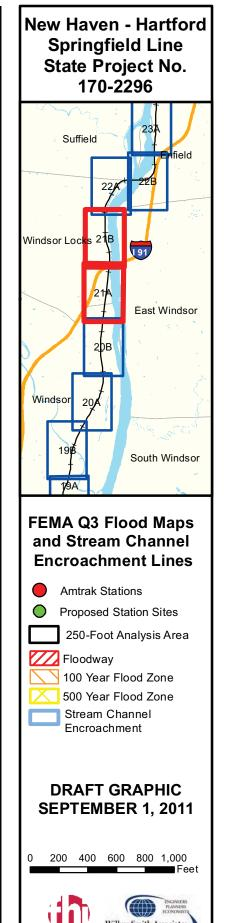


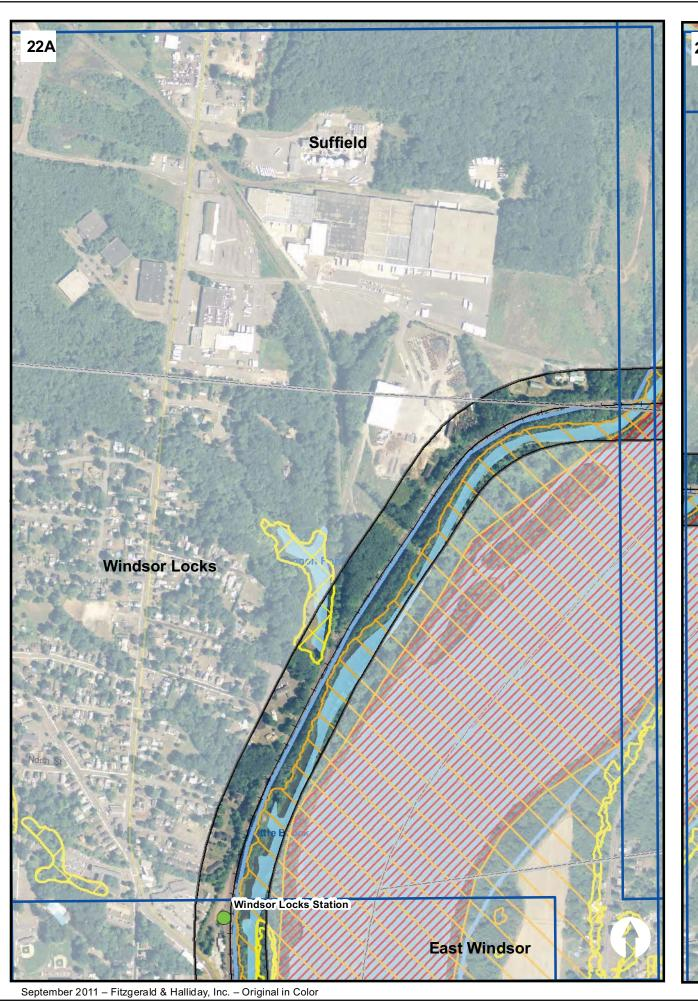


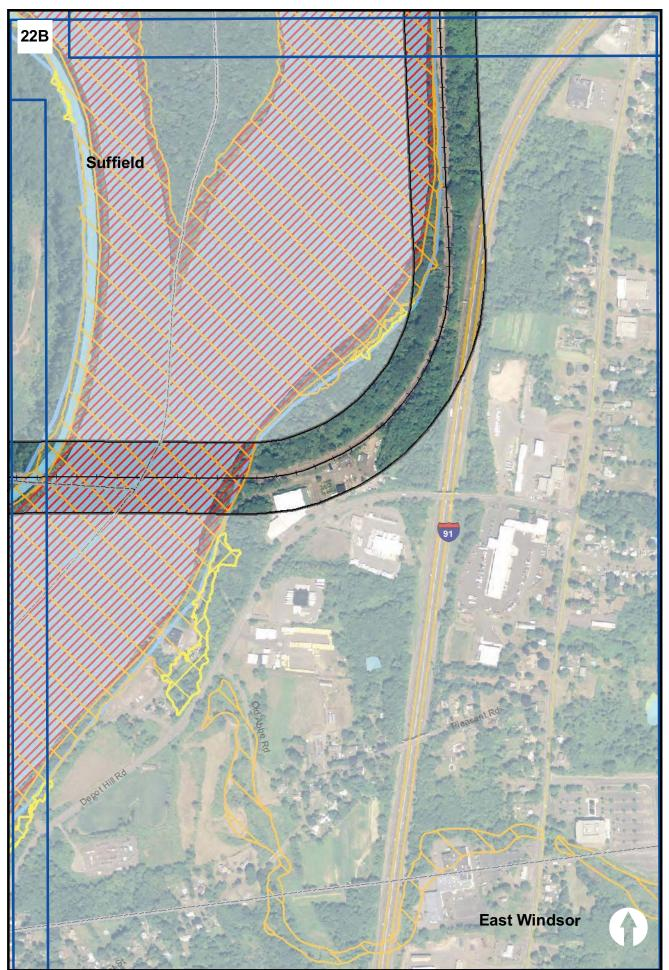


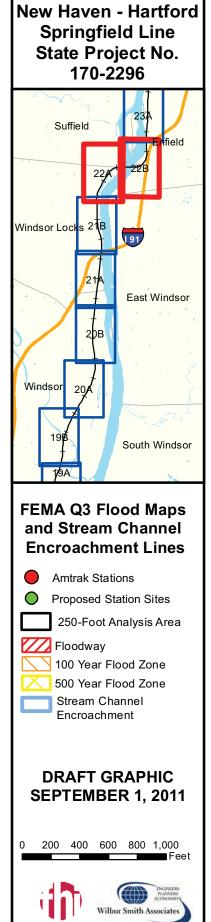


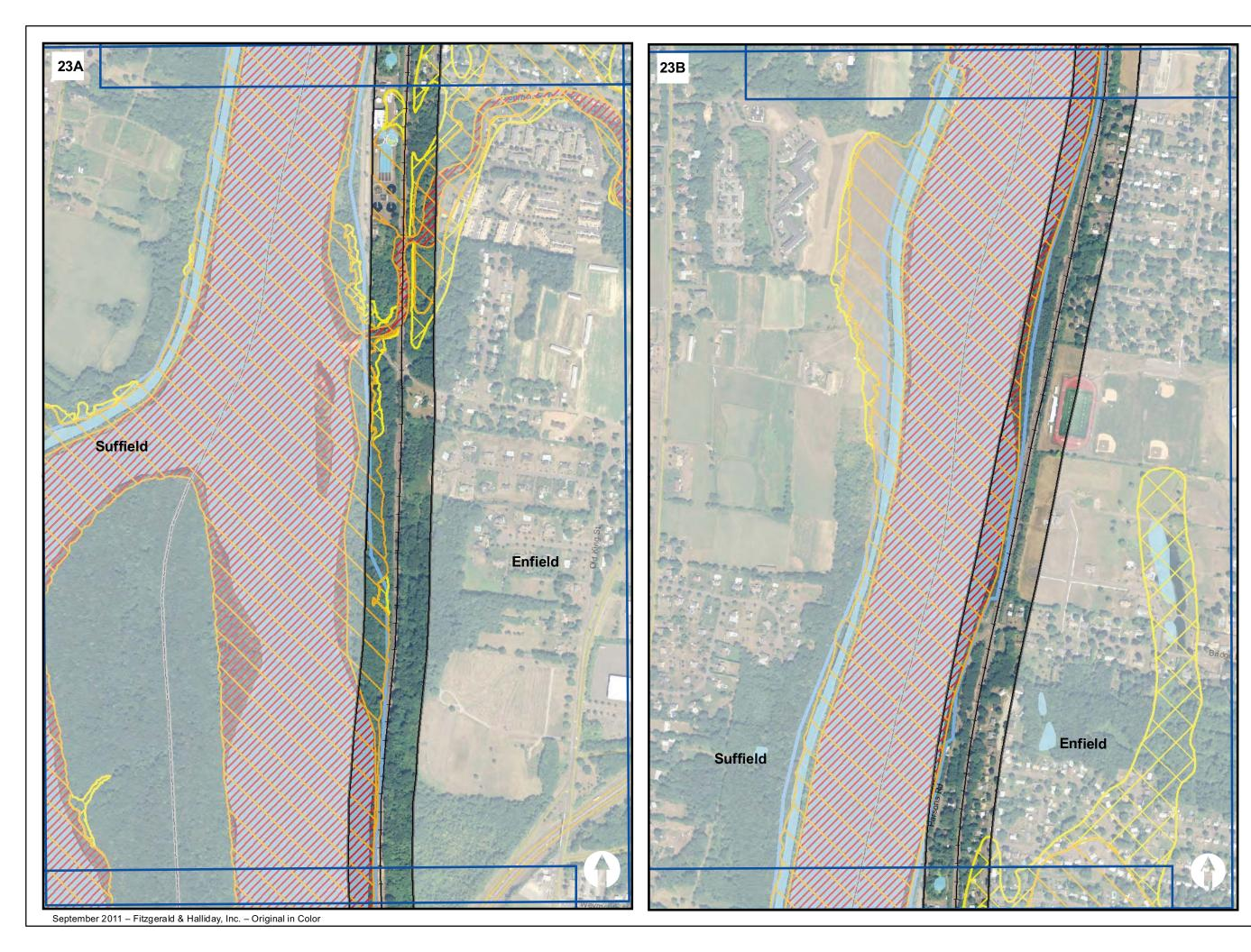




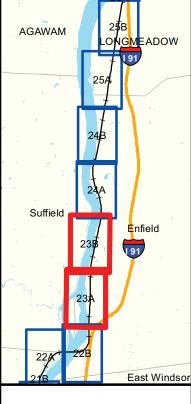








New Haven - Hartford Springfield Line State Project No. 170-2296



FEMA Q3 Flood Maps and Stream Channel Encroachment Lines

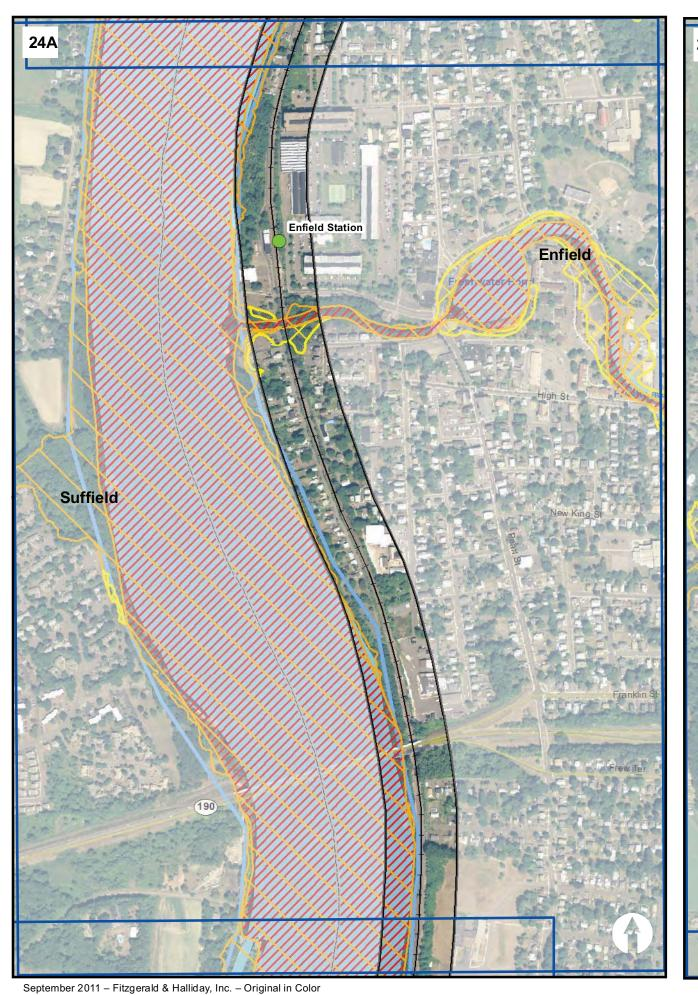
- Amtrak Stations
- Proposed Station Sites
- 250-Foot Analysis Area
- Floodway
- 100 Year Flood Zone
- X 500 Year Flood Zone
 - Stream Channel Encroachment

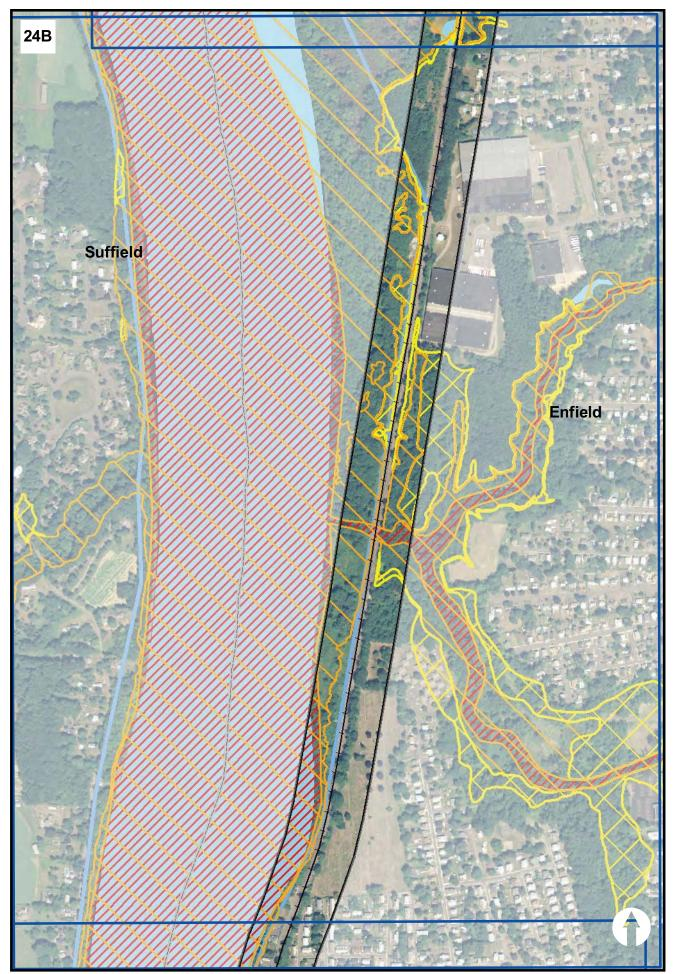
DRAFT GRAPHIC SEPTEMBER 1, 2011

0 200 400 600 800 1,000 Feet

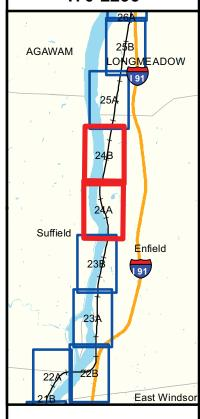








New Haven - Hartford Springfield Line State Project No. 170-2296



FEMA Q3 Flood Maps and Stream Channel Encroachment Lines

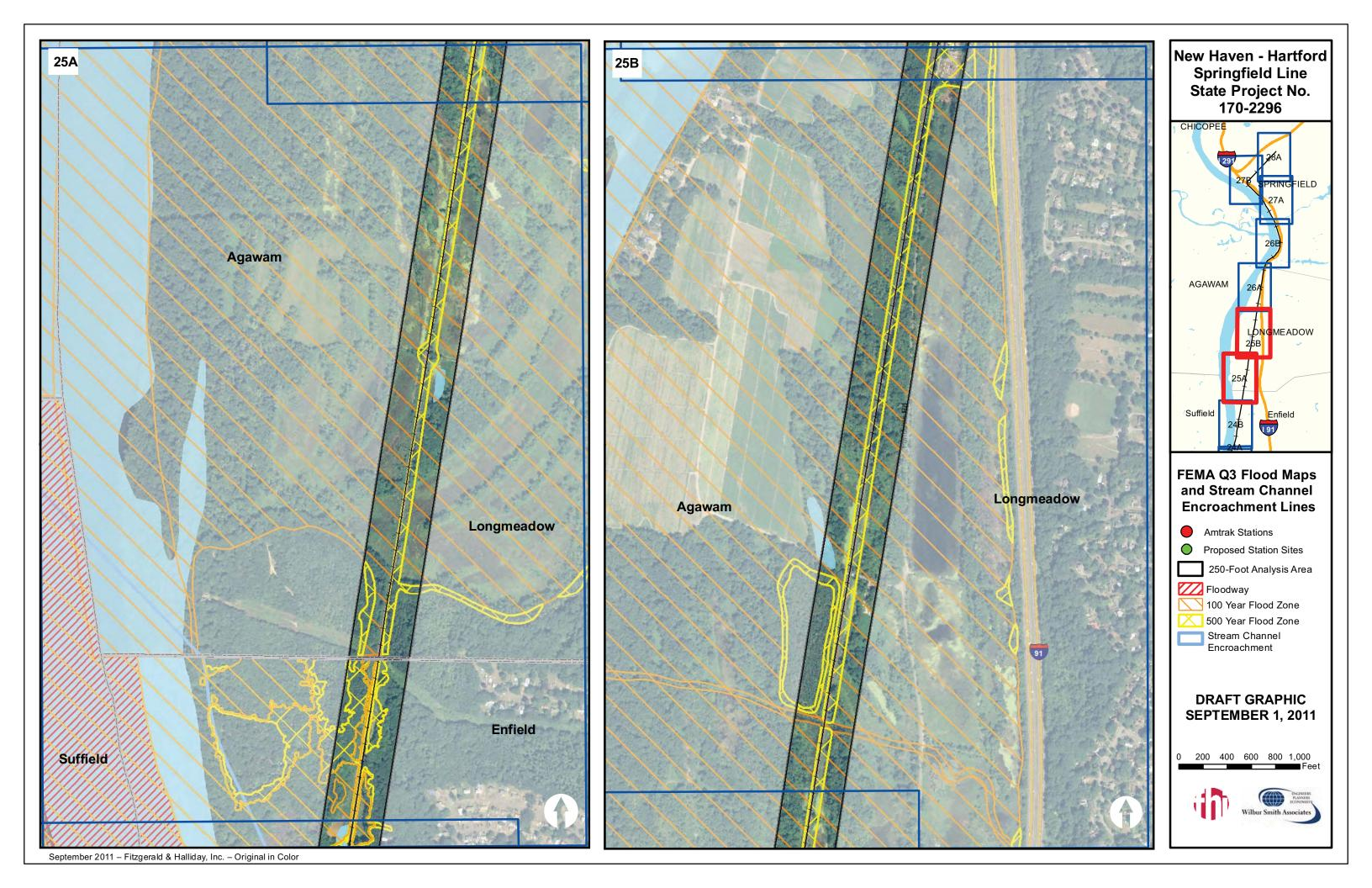
- Amtrak Stations
- Proposed Station Sites
- 250-Foot Analysis Area
- Floodway
- 100 Year Flood Zone
- 500 Year Flood Zone
- Stream Channel Encroachment

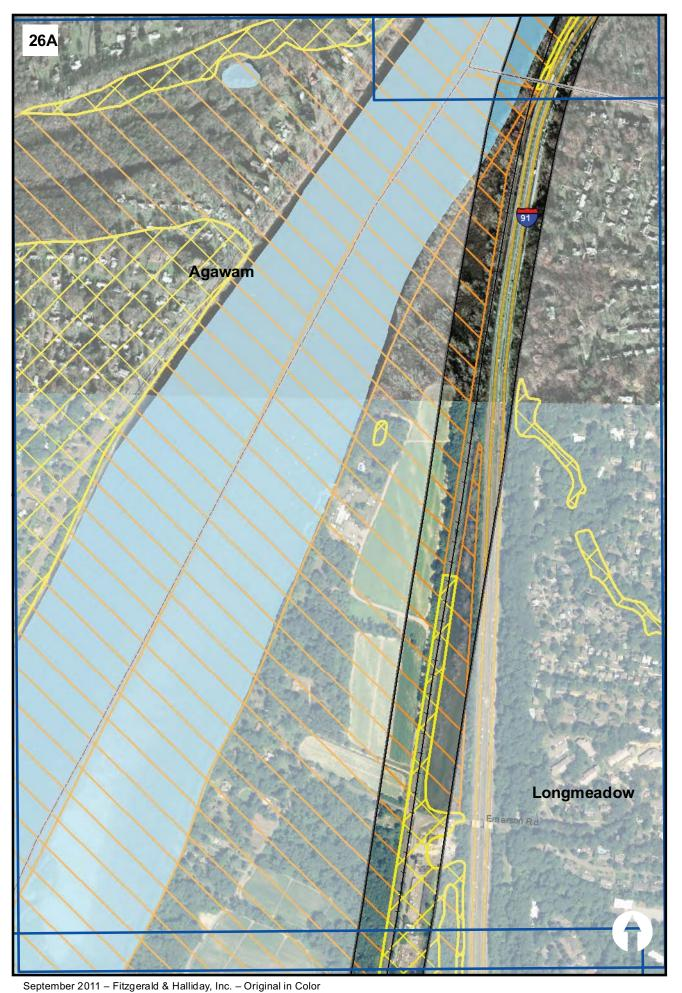
DRAFT GRAPHIC SEPTEMBER 1, 2011

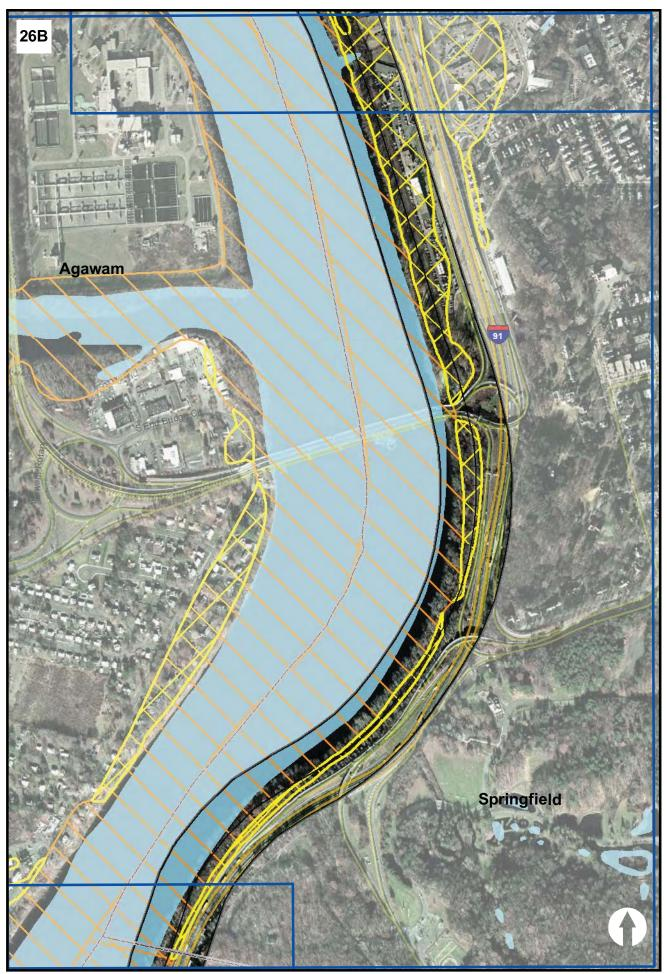
0 200 400 600 800 1,000 Feet











New Haven - Hartford

Springfield Line
State Project No.

170-2296

MEADOW

FEMA Q3 Flood Maps and Stream Channel Encroachment Lines

Amtrak Stations

Floodway

Proposed Station Sites

250-Foot Analysis Area

100 Year Flood Zone 500 Year Flood Zone

Stream Channel Encroachment

DRAFT GRAPHIC

SEPTEMBER 1, 2011

0 200 400 600 800 1,000

CHICOPE

